

# 2007 – 08 ANNUAL PARKING REPORT

**NETWORK MANAGEMENT Parking Services Section** 



COI	NTENTS	
	Subject	Page No.
<b>1</b> 2	Introduction Progress  Pay by Phone Hot Line Safer Parking Scheme Operational Transparency Training & Development	<b>4 5</b> 5 6 7 8
3	Performance Indicators	10
4	Key Statistical Information  Off Street Parking On Street Restrictions Provision for Disabled Badge Holders Parking Permit Sales Penalty Charge Notices (PCN's)  Off Street PCN's On Street PCN's Clamping & Removal Fall in the number of PCN's PCN Outcome Summary Analysis of Cancellations PCN Enforcement Policy Objections & Representations	12 12 13 13 14 14 14 15 15 18 19 22 28
5	Financial Performance 2007/2008  Parking Services Budget  Parking Services Income and Expenditure  Distribution of 'balance to council funds'  Residents Parking	30 30 31 32 33

LIST OF	TABLES	
No.	Contents	Page No
1	Performance Indicators	10
2	Off Street Parking Capacities	12
3	Total Lengths of controlled on street restrictions	12
4	Annual Number of Permits issued by Type	13
5	PCN's Issued by On Street & Off Street	14
6	PCN Outcome Summary	18
7	PCN Correspondence Summary	29
8	Parking Budget Breakdown	30
9	Allocation of Parking Income	32
10	Residents Parking Account	33

<b>CHARTS</b>		
No.	Contents	Page
		No
1	No. of Users of Pay by Phone	5
2	Parking Income	31
3	Parking Expenditure	31
4	Distribution of Net Parking Income	32

APPEND	DICIES	
No.	Contents	Page No
Α	PCN issue by Car Park	34
В	PCN issued by Contravention Code	35
С	PCN issued in streets where permanent restrictions are in force.	36
D	PCN Cancellation Reasons	50
E	Parking Contravention Codes, Observation Times & Grace Periods	52

# 1. Introduction

- This is the second Annual Parking Report and it provides an overview of the activities of the service during the financial year 2007/08 together with key service performance outcomes. The Council is committed to being transparent about its parking and enforcement activity and will publish core statistical and financial information each year: for example, the number of parking tickets (penalty charge notices) it issues, the income and expenditure on its 'parking account' and how the parking surplus is spent. The annual report is intended to explain to the public how the service is managed and to provide information regarding its performance.
- There is a high demand for parking in York and a key objective of the enforcement policy is to maintain a balance between the different requirements of residents, visitors, businesses and access for disabled people, and to keep the traffic moving and improve the flow of public transport through increasing:
  - Protection and enforcement of loading restrictions, bus stops, cycle lanes and traffic routes
  - Enforcement of designated parking spaces, including disabled bays, taxi bays, and resident parking spaces
  - Compliance with existing parking regulations
  - Use of parking spaces
  - Emergency vehicle access
- 2007/08 was the last year that decriminalised parking was operated under the 1991 Road Traffic Act prior to the introduction of the provisions of Part 6 of the Traffic Management Act of 2004 on 31 March 2008.
- Part 6 of the Traffic Management Act 2004 consolidates the law regarding civil enforcement of parking, The Department for Transport guidance to local authorities on civil enforcement has recently been published (*Traffic Management Act 2004*, *Statutory Guidance to Local Authorities on the Civil Enforcement of Parking Contraventions*, *DfT*, *July 2007*) and requires that local authorities produce an annual report on their enforcement activities.
- This report gives statistics and analysis in respect of the period 1 April 2007 to 31 March 2008.

# 2. Progress

#### Pay by Phone

0

York became the first Council in England, and outside London, to introduce the ability to pay for parking by mobile phone in November 2005. This service covers off-street pay and display parking areas and is operated, on behalf of the Council, by a leading company in payment by phone technology; Verrus. The system allows customers to pay for their parking by means of a mobile phone thus eliminating the requirement to carry large amounts of change. A convenient feature of the system is that it allows parking time to be extended without the customer having to return to the car park. This enables motorists to continue to enjoy the attractions of York without having to worry about their pay and display tickets expiring.

Use of payment by phone has gradually increased and the total number of users at the end of March 2008 was 154,556. The number of users in 2007/08 alone was 94,087 an increase of 79% on the 2006/07 figure of 52,469. The average monthly usage in 2007/08 was 7,840 up from 4,372 in 2006/07.

Users by Month November 05 to March 08

12000
10000
8000
4000
2000

Chart 1 - No of Users of Pay by Phone

In revenue terms, since the system was introduced £759,112 worth of parking has been paid for by mobile phone users. In 2007/08 the total payment was £446,272, which shows an increase of 65% on the 06/07 figure of £270,130.

The scheme has proved to be extremely popular with close to 8% of all parking payments now being received from Pay by Phone customers. This proportion is continuing to increase as more customers recognize the

convenience that it offers. In time this will reduce the need for cash collections from the pay and display machines and produce benefits in terms of reduced security and maintenance costs. The system has already had significant benefits for regular users by enabling them to purchase weekly and 24 hour parking at considerable discounts, with a 50% further reduction on weekly tickets for those residents with low emission vehicles.

There was a special promotion of the scheme on 21<sup>st</sup> and 22<sup>nd</sup> of November 2007. All parking that was paid for through a mobile phone was charged at 50 pence an hour and additional parking staff were on hand in the car parks to promote the service and offer advice on making payment by phone. The promotion was extremely successful with over one thousand users during the two day period which was double the usual number of users. Also over 500 of those users were new users compared with the average number of new users of 50 per day.

#### **Hot Line**

The Council's Parking Services Team operate a free hot line service for residents who wish to report illegal parking. Parking Services set up the parking hot line to enable the Parking Attendants to respond as soon as possible to any reported parking offences and so that enforcement could be targeted to locations where restrictions were being ignored. York is one of the few authorities in the country to offer such a service for their residents.

The hot line number is 0800-1381119. When someone calls the number they hear a recorded message explaining that they will be passed to an operator who will take the details of the illegal parking and pass it to the Parking Team. The message is then sent by text message to the mobile phones of the Team Leaders (the supervisors of the Parking Attendants) and to the Council's CCTV Control Room at Fulford Road Police Station. The Team Leaders then contact a Mobile Parking Attendant by means of the Parking Section's radio control system and detail a Parking Attendant to go to the location concerned. Several Parking Attendants are now qualified to ride the three motor scooters that the team has and this has considerably improved the response times to calls.

The service is particularly effective for those who live in resident parking areas and are concerned about the parking of vehicles that do not display valid resident permits, but it can also be used to report any parking infringements, such as parking on a yellow line or in a marked disabled bay. The target for dealing with calls to the hot line is 45 minutes, which includes reaching the location and, if necessary, issuing a PCN (penalty charge notice). The number of calls responded to in 2007/08 was 2,308 and the target was achieved in 78% of calls. Sometimes the vehicle may have left before a Parking Attendant can attend to the call, or the Parking Attendant might find that the vehicle is actually not committing a parking contravention, but 42% of calls did result in the issue of a PCN.

#### Safer Parking Scheme

The Safer Parking Scheme is an initiative of the Association of Chief Police Officers aimed at reducing crime in parking facilities.

Safer parking status; Park Mark, is awarded to parking facilities that have met the requirements of a risk assessment conducted by specially trained Police staff. These requirements mean the parking operator has put in place measures that help to deter criminal activity and anti-social behaviour, thereby doing everything they can to prevent crime and reduce the fear of crime in their parking facility.

For customers, using a Park Mark Safer Parking facility means that the area has been vetted by the Police and has measures in place to create a safe environment. The scheme is managed by the British Parking Association (BPA) and supported by the Home Office.

Further progress in achieving the award for all the Council's car parks was made during 2007/08 and the Council now has 16 car parks that have achieved the Park Mark status, which represents 80% of all the car parks.

#### **Operational Transparency**

In 2007 operational protocols were established and formalised with the aim of improving consistency of both the enforcement team, when deciding whether to issue a PCN, and the office team when considering any representations arising from the issue of a PCN. This has resulted in a greater understanding amongst the team of what their roles and requirements are, and, as a consequence, fewer PCN's being issued for what the public could conceive of as trivial contraventions, (for example; vehicles that are not parked completely within the bay markings in a car park), and more emphasis being placed on the enforcement of on-street restrictions with a resultant reduction in the level of enforcement in off-street car parks.

This is in line with government policy as can be demonstrated by the introduction in 2008/09 of differential parking penalties. This entails generally charging a higher rate for on-street contraventions and a reduced rate for off-street contraventions. The setting of operational protocols and guidance has also resulted in a high level of consistent treatment of representations by the parking office staff.

A culture of transparency, both within the parking team and in its dealings with the public, is actively encouraged. Efforts have been made to try to remove the public perception that parking enforcement is operated purely as a money making venture and to stress that the emphasis lies on traffic management and not with revenue collection.

This transparent approach can be seen by the increased information about parking enforcement policy and procedures that is evident on the Council

website and in the literature that the parking team has produced. In particular, the publication of policies for enforcement and the processing procedures for PCN's. It was felt that there was a need to improve public awareness of what the Council policies on enforcement and cancellations are in order to remove any possible misconceptions.

As part of this transparent approach this report includes the Council's policy on cancellations, and at Appendix E the Council's observation times and grace periods for parking contraventions.

## **Training and Development**

Emphasis has been placed on the training and development of the Parking Services staff during 2007/08, in the belief that this will improve their self-esteem and job satisfaction and, in turn, increase public confidence and respect. Considering the potential for conflict in the job, the investment in training and development has improved the knowledge and skills of the team. Whilst many motorists do feel that they have a legitimate reason for disputing a PCN, remarkably few of those reasons are due to an error on the part of the Parking Attendant (only 0.73% of all PCN's). Similarly whilst motorists may disagree with a decision to reject their representations, only five complaints were received from motorists concerning the way they have personally been dealt with by the parking office team. Considering that the team dealt with over seven thousand letters from people who disagreed with the issue of a PCN, this is an extremely low number of complaints (only 0.07% of all letters received).

Much of the training during 2007/08 concentrated on preparation for the changes to legislation and hence, procedures, for the implementation of Part 6 of the 2004 Traffic Management Act (TMA). Training courses for all parking staff, and staff of other sections that are closely linked with parking, were held in November, and several members of the team also attended seminars and conferences on the 2004 Act and its implications for parking enforcement.

In tandem with training for the TMA, training for the NVQ Level 2 in Parking Controls has continued during the year with the object of all Parking Attendants being NVQ qualified as soon as possible. Of the 24 staff, 16 had achieved the qualification by the end of 2007/08. The Parking Patrol Supervisor also gained the NVQ Level 3 in Parking Supervisory Duties.

Another objective is for all Parking Attendants to be First Aid Qualified as it is recognised that this can be a useful qualification for them to have in view of their front line ambassadorial role. Of the 24 Attendants, 20 are now first aid qualified. Their first aid knowledge has been of benefit on several occasions during 2007/08, including attending to a man who fell and injured his head in a car park, and assisting a woman who was found unconscious in the street prior to the arrival of an ambulance.

Other training that has been provided for the team during the year includes equalities training, leadership and supervisory training.

Every member of the Parking Services team had an annual performance and development review meeting during the year and training and development needs formed a crucial part of that review.

# 3. Performance Indicators

Parking Services performance is measured against several indicators. The indicators and the actual performance during 2007/08 are shown below. For comparison the figures for 2006/07 are also provided.

Table 1 - Performance Indicators

Performance Indicator	Target	Actual 06/07	Actual 07/08
Letters responded to within 10 days	95%	87%	95.52%
% of PCNs that resulted in an appeal to NPAS	1%	0.029%	0.051%
% of hotline calls responded to within 45 minutes	100%	89.6%	78%
Patrols			
Residents Parking areas	3 per week per street	3.6	4.64
Prohibited waiting (Inner York-within 1 mile of Centre)	3 per week per street	3.1	4.64
Prohibited waiting (Outer York – remainder of City)	2 per week per street	1.8	3.07
Loading bans	6 per week per street	6.2	5.95
On Street Specific Marked Bays e.g. Disabled, Taxi, Police, & Bus Stop Clearways	4 per week per bay	4.3	5.41
School No Stopping Areas	2 Schools per week during term time.	2.4	1.91
Limited waiting On Street	2 per week per street	1.9	4.25
Clearways	1 per week per street	1.0	2.95
On Street Pay and Display	5 per week per street	5.4	6.28
Off Street Pay and Display	7 per week per car park	7.2	6.1

It can be seen from the above figures that more emphasis has been placed on patrolling in resident parking areas and in prohibited parking places. In both these areas the number of patrols has increased. This follows a policy decision to gradually transfer staff resources onto street enforcement and is in accordance with the key aims of parking enforcement of keeping the traffic moving, improving the flow of public transport and road safety. It is also in line with recent government guidance from the Department for Transport in the 'Operational Guidance to Local Authorities: Parking Policy and Enforcement, Traffic Management Act 2004' which emphasises the traffic management

purposes of civil parking enforcement, and the introduction, at the end of March 2008, of differential parking penalties. Differential parking penalties initiated higher level penalties for parking at locations where parking is prohibited and lower level penalties for overstaying where parking is permitted.

It is also pleasing to note that over 95% of correspondence was responded to within the Council target of ten working days.

# 4. Key Statistical Information

### **Off street Parking Capacities**

Table 2 below gives the number of spaces by car parks operated by the council in 2006/07 and 2007/08.

Table 2 – Off Street Parking Capacities

	Number of spaces		
Car park	2006/07	2007/08	
Foss Bank	316	316	
Esplanade	75	75	
Marygate	352	352	
St George's Field	410	410	
Union Terrace	216	145	
Nunnery Lane	193	193	
Bootham Row	100	100	
Shambles	269	269	
Haymarket	102	102	
Monk Bar	243	243	
Kent Street	374	0	
Castle	318	318	
Piccadilly	287	287	
Peel Street	77	77	
Castle Mills	73	73	
Union Terrace Coach Park	35	35	
Kent Street Coach Park	27	27	
TOTALS	3467	3022	

- Kent Street Car Park was sold in March 2007 to a private sector company (Q Park). The Shambles Car Park was sold by Joseph Rowntrees and, from April 2008, has been managed by Q Park.
- Part of Union Terrace Car Park was used as the location for the new Arc Light building and so the number of car park spaces was reduced.

#### On Street restrictions

Table 3 gives the total length, in metres, of controlled on street restrictions in 2006/07 and 2007/08.

Table 3- Total Lengths of Controlled On-Street Restrictions

	07/08 (Metres)
Respark	26,956
Pay and Display	5,006
Limited Waiting	2,941
Yellow Lines (Prohibited Waiting)	570,489
Others	2,000
TOTAL	607,392

## **Provision for Disabled Badge Holders**

Disabled badge holders may park free of charge in all of the off-street car parks. There are disabled badge holder only bays in thirteen of the car parks.

Disabled badge holders may also park free of charge and for an unlimited time in on-street pay and display bays and in resident only parking bays. There are disabled badge holder only bays in Tower Street and in Library Square.

A City Centre Access Guide for the disabled is available to download from the Council website at:

http://www.york.gov.uk/content/45053/64897/133965/city\_centre\_access.pdf

#### **Parking Permits Sales**

Table 4 gives the number and type of permits issued during the last 3 financial years.

Table 4 - Annual No of Permits Issued by Type

Resident Parking Scheme Permits	05/06	06/07	07/08
Household Permit	4,818	5,035	4,956
Visitor Permits	190,000	194,000	201,000
Household (Low Emission Vehicles)	2	22	55
Second Vehicle Permits	569	610	698
Third Vehicle Permits	15	21	12
Business Permit	86	85	69
Guest House Permit	142	244	181
Commercial Permit	3	3	10
House of Multiple Occupancy Permit	26	54	74
House of Multiple Occupancy Permit (Low Emission Vehicles)	0	0	1
Property Permit	4	9	6
Landlord Permit	4	5	7
Community Permits	1766	670	1000
Community Permits (Low Emission Vehicles)	4	0	1
Carers and Disabled Resident Permits	109	121	104
Car Park Permits			
Frequent User Pass	145	160	101
Frequent User Pass (Low Emission Vehicles)	0	4	5
Resident Contract Permits	164	166	270
Season Tickets	460	432	393
Season Ticket (Low Emission Vehicles)	0	26	40
Resident Discount Badges	5272	1464	6016

#### **Penalty Charge Notices (PCN's)**

There is a fine balance between the level of enforcement that is affordable in terms of operational costs and the need to deter illegal parking in order to keep the traffic moving. If enforcement is increased then operational costs will rise but illegal parking should fall. Similarly if enforcement is reduced, operational costs will fall but illegal parking may rise. Achieving the right balance is difficult particularly with the budget pressures that local authorities face.

Table 5 shows the number of PCN's Issued over the last 3 financial years divided into On-Street and Off-Street contraventions. The On-Street contraventions are sub-divided into those occurring on yellow lines, resident parking areas, pay and display bays and others.

2005/06 % 2006/07 % 2007/08 % On-Street Yellow Lines 8,944 32 6,725 29 6,668 31 25 Resident Parking 4,662 16 4,655 20 5,267 8 Pay & Display Bays 2,376 2,120 9 1,435 7 6 6 1,070 5 Other On-Street 1,783 1,504 Sub Total On-Street 17,765 62 15,004 64 14,440 68 Off-Street Car Parks 10,702 38 8,414 36 6,816 32 Total 28,467 23,418 21,256

Table 5 - PCN's Issued - On Street & Off Street

#### Off Street PCN's

A total of 6,816 PCN's were issued within the Council car parks in 2007/08. This is down on 2006/07 when 8,414 were issued and also on 2005/06 with a total of 10,702. In all three years the highest volume of PCN's were issued for parking contraventions in Castle Car Park. As can be expected, 88% of the PCN's issued in car parks were for either parking without payment or because the parking time purchased had expired. However, the proportion of PCN's issued for expired payments has reduced from 53% of all PCN's issued in car parks in 05/06 to 45% in 07/08. This may suggest that the pay by phone system is having the desired effect and customers are topping up their payment without having to return to the car park.

Appendix A give a full breakdown by car park with Appendix B detailing the reasons for the issue of PCN's in the car parks.

#### On Street PCN's

A total of 14,440 PCN's were issued on-street during 2007/08. This again is lower than in 2006/07 when 15,004 were issued and lower than the total of

17,765 for 2005/06. The highest number of PCN's were issued in North Street 499, St Saviourgate 443 and Piccadilly 385.

31% of the contraventions in 2007/08 were for parking where waiting or loading restrictions are in place (yellow lines) with 25% being for parking in the resident parking zones without a valid permit and 7% for contravention of the on-street pay and display restrictions.

Appendix C gives a street by street breakdown of the PCN's issued in each of the three years and Appendix B provides the reasons for the issue of all onstreet penalty charge notices.

#### **Clamping and Removal**

The Council has a policy of using the clamping and removing of vehicles as a deterrent against those small numbers of persistent evaders who repeatedly ignore the parking restrictions. A persistent evader is defined as a motorist who has three or more outstanding PCN's for the vehicle and these have not been paid or challenged. Usually this is because the vehicle keeper is not registered, or is not correctly registered, on the DVLA database and the owner does not pay the penalty charge notices or challenge them because they are confident that they cannot be traced. The benefit of clamping and removal is that it requires proof of ownership, and, thereby, an address before the vehicle is released. The motorist can thus be pursued for any outstanding penalty charge notices once a legitimate name and address have been provided.

The number of vehicles clamped was only eleven in 2007/08 and the number removed was just four.

#### Fall in the number of PCN's issued

Table 4 shows a fall in the number of PCN's that have been issued. The total number has fallen by over 25% from 28,467 in 2005/06 to 21,256 in 2007/08.

Compliance with the parking regulations must be the objective of any parking enforcement regime, and a reduction in the number of PCN's is a clear indicator that would suggest that this is, indeed, occurring and hence that civil parking enforcement has been a success in York. However, it would be rather too simplistic to suggest that compliance, in isolation, has resulted in a fall in the number of PCN's and there are several other factors that are thought to have contributed:

#### National Trends

In her forward to the Joint Report of the Parking Adjudicators for England and Wales January 2007 to March 2008 the Chief Adjudicator, Caroline Sheppard makes the following point on this trend as follows:

"A startling factor that emerges from these appeals is that the number of PCNs issued by Councils outside London has diminished over the years. This, of course, is precisely what one would expect when a Council takes over civil enforcement powers. Clearly where there is a need to control parking and enforce those controls, a robust scheme of enforcement should always give rise to increased compliance. This is a clear indication from the PCN issue figures published by the Adjudication Service over the years. The period covered by this report is no exception. We have published a snapshot of some randomly picked councils which clearly demonstrates the extent to which the reduction in the number of PCN's provides an entirely different picture of parking enforcement than that portrayed in some of the press".

Whilst not true in every case, the trend is particularly apparent in Councils that have taken over the enforcement powers from the Police and have been operating civil parking enforcement for a number of years, probably because the public have realised that enforcement, which was virtually non-existent under the Police, has substantially increased and they are no longer likely to get away with illegal parking. For example in Bristol the number of PCN's fell by 45% between 2005 and 2007, Bath by 42%, Stoke by 40%, Portsmouth by 37%, Doncaster by 30%, and Liverpool by 23%. It should be emphasised that the purpose of PCN's is to dissuade motorists from contravening the parking restrictions and to encourage them to pay the appropriate parking charges. The steady reduction in the number of PCN's that have been issued provides evidence that the parking enforcement team have been very successful in deterring illegal parking.

#### Emphasis on Street Enforcement instead of Car Parks

A policy in support of traffic management objectives has been adopted, concentrating staff resources away from car parks and more onto street enforcement. This decision is in line with the core aims of parking enforcement of keeping the traffic moving and improving the flow of public transport. Approximately 57% of patrol time is now spent on street, including 28% in resident parking streets, and only 43% in car parks. This has lead to a greater presence in resident parking areas but a reduced number of PCN's, because car parks are easier for the enforcement team to patrol as there are more vehicles in a smaller area to check. In 2005/06, 38% of all PCN's were issued in car parks but this figure has fallen to 32% in 2007/08. The number of PCN's issued in car parks has reduced by 36% from 10,718 to 6,817 whilst overall the number of pcn's has reduced by 25%.

#### Reduction in the issue of PCN's for minor parking contraventions.

Less emphasis is now given to minor offences such as where motorists have paid the appropriate fee but may have parked slightly out of a parking bay. A careful check is made before a PCN is issued to a vehicle for parking out of bay and a PCN is only issued as a last resort when a vehicle is clearly causing an obstruction rather than with, for example, one wheel overhanging the bay marking. This has resulted in a fall in the number of PCN's issued and

it has virtually eliminated the criticism that resulted from enforcement of such minor contraventions. PCN's issued for parking out of a bay have decreased by 84% from 744 in 2004/05 to only 119 in 2007/08.

#### Payment By Phone

The introduction of the pay by phone facility has resulted in a reduction in the number of parking contraventions due to pay and display tickets having expired. This is because of the pay by phone facility for extending the time purchased without having to return to the car park. The number of PCN's issued for expired tickets have dropped by 46% from 5,712 in 2005/06 (i.e. prior to the introduction of payment by phone) to 3,089 in 2007/08. This can be compared to a fall in the issue of all pcn's of only 25%.

#### **PCN Outcome summary**

Table 6 shows the outcome of PCN's issued over the last three financial years:

Table 6 - PCN Outcome Summary

	2005/06	%	2006/07	%	2007/08	%
No of PCN's issued	28467		23418		21256	
No. of PCN's Paid	20432	72	16575	71	15584	73
No paid at discount rate	16802	59	13474	58	12228	58
No paid at other rates	3630	13	3101	13	3356	15
No. still being pursued	78	0.25	478	2	936	4
No. passed to Bailiffs	2355	8	889	4	1298	6
No of PCN's cancelled	6804	24	5803	25	4162	20
First offences*	3095	-11	2772	12	2204	10
Other Reasons	3709	13	3031	13	1958	9
No written off	1153	4	562	2	574	3

\*'First Offences' in the table refer to those PCN's that have been issued because a resident permit, pay and display ticket or disabled badge was not clearly visible in the vehicle. In such cases, in line with Council policy, the PCN will be cancelled provided that the motorist subsequently provides evidence that they do have a valid permit, but simply forgot to display it, or displayed it incorrectly, and this is their first PCN within the last twelve months. Most local authorities have similar cancellation policies on the grounds that it is reasonable not to penalise a motorist who has purchased a permit/ticket but made a simple mistake in either, forgetting to display it, or displaying it in such a manner that the Parking Attendant is unable to assess its validity. Half of all cancellations fall within this category. The policy is particularly important to safeguard the reputation of the Council amongst tourists because, to penalise motorists for making such a simple error on a first occasion, would leave a poor lasting impression of the City for many visitors.

The number of PCN's that are paid, and those that are paid at the discount rate, which is 50% of the full amount, has remained at similar levels over the last three years and is in line with the national average for payment of PCN's at around 70%.

The difference between PCN's that are 'Cancelled' and those that are 'Written Off' is that cancellations refer to cases where Parking Services have decided to cancel the PCN, which could be for a variety of different reasons (see below for an analysis of the cancellations in 2007/08), whereas a 'write off' occurs when a PCN has gone through all the various legal stages and been passed to a Bailiff Company, but has subsequently been returned by that Bailiff Company because they are either unable to trace the debtor or the debtor has insufficient funds to pay the debt. Therefore, in no respect has the PCN been wrongly issued or wrongly 'cancelled'. It is simply a debt that is impossible, or at least uneconomic, to pursue any further.

#### **Analysis of Cancellations**

It is sometimes wrongly assumed that, because approximately 20% of all PCN's that are issued are subsequently cancelled, they are being cancelled without sufficient reason or they are being wrongly issued by the Parking Attendants.

To dispel that myth it is necessary to consider in some detail why PCN's are cancelled.

Appendix D shows the reasons why PCN's are cancelled and the number and percentage cancelled for each reason. In total out of the 21,256 PCN's issued in 07/08, 19.61% have been cancelled.

However, as the following analysis of cancellations shows, if those PCN's that are cancelled due to Council Policies (12.75%) and parking law (4.15%) and exceptional mitigating circumstances (1.41%) are removed from the equation, the actual number and percentage of PCN's, that are cancelled due to issuing mistakes, administrative omissions, legal discrepancies and IT problems is only 274 or 1.29%.

# a) Council Policy (2,711 PCN's, 12.75% of PCN's issued)

- i) 'Resident Permit Holder 1<sup>st</sup> Offence' (827 PCN's, 3.89% of all PCN's issued). This means that a permit holder has been issued with a PCN for failure to display a permit but, in accordance with Council Policy, because it was their first offence it has been cancelled. In summary, the Parking Attendant correctly issued the PCN, however, the permit holder has provided evidence that they do have a valid permit but they either forgot to display it completely or displayed it incorrectly.
- ii) 'Pay and Display Ticket 1<sup>st</sup> Offence' (786 PCN's, 3.7% of PCN's issued). Again the PCN has been issued correctly by the Parking Attendant because a pay and display ticket was not displayed on the vehicle but the PCN has been cancelled, in accordance with Council policy, because a valid ticket has subsequently been produced and it is the first time that that person has been issued with a PCN.
- iii) 'Disabled Badge Holder 1<sup>st</sup> Offence' (504 PCN's, 2.37% of PCN's issued). This is similar to 'Resident Permit Holder 1<sup>st</sup> Offence' in that the PCN was correctly issued by the Parking Attendant because the disabled badge was not displayed or, more commonly, displayed incorrectly. In accordance with Council policy, when a valid disabled badge is subsequently produced the PCN will be cancelled, with a warning to display the badge correctly, provided that it is a first offence.

- iv) The other category where the first offence rule applies is for 'permit holders in car parks' who forget to display their permit or display it incorrectly; (88 PCN's, 0.41% of PCN's issued).
- v) 'Training and Spoiled PCN including Drive Aways' (497 PCN's, 2.34% of PCN's issued). These PCN's have not actually been issued but are on the live system and so are technically recorded as being 'cancelled'. PCN's issued for training purposes are when a new Parking Attendant is learning the job and fictitious vehicles are used as examples, 'drive aways' occur when the Parking Attendant has entered the details of the offence in their hand-held computer but the driver of the vehicle returns before the Attendant can attach the PCN to the vehicle. (On this point the law was changed on 31 March 2008, and, if a vehicle is driven away or a motorist prevents a Parking Attendant from issuing it by obstruction, violence or the threat of violence, a PCN may, if the Parking Attendant has begun to prepare it, be issued by post to the vehicle owner).
- vi) 'Pay and Display Machine Faults', (9 PCN's, 0.04% of PCN's issued) if a pay and display machine has a fault when a motorist is attempting to obtain a ticket, then the Council policy is, quite rightly, to cancel the PCN.

# b) Parking Law (884 PCN's, 4.15% of PCN's issued)

- i) 'Foreign Driver or Vehicle Owner' (423 PCN's, 1.99% of PCN's issued). If a foreign driver does not pay the PCN then there is nothing that can legally be done to recover payment from them in their own country even if it were possible to discover their names and addresses. So, unless payment is received for the PCN, it must be cancelled.
- ii) 'DVLA' (292 PCN's, 1.37% of PCN's issued) The Council is unable to trace the owner of the vehicle because the record is out of date or incorrect;— This means that the new owner of the vehicle has failed to register it with the DVLA and so the owner does not pay the PCN as they are safe in the knowledge that the Council cannot obtain their name and address details from the DVLA. As a means of preventing this happening the Council introduced the clamping and removal of the vehicles of persistent evaders (see above).
- iii) **Evidence of Loading/Unloading Provided**, (90 PCN's, 0.42% of PCN's issued) in this case the Parking Attendant has observed a vehicle parked on yellow lines for at least 5 minutes and seen no sign of any loading/unloading taking place and so has, quite correctly, issued a PCN. The motorist subsequently provides evidence, such as a delivery note, to show that loading/unloading was taking place and, therefore, the PCN is cancelled on the grounds that the vehicle was legitimately parked as there is an exemption to the waiting restrictions for loading or unloading.
- iv) **Illness of Vehicle Driver**, (26 PCN's, 0.12% of PCN's issued) if the driver provides medical evidence that they were unable to drive their vehicle through illness or injury the PCN must be cancelled.

- v) **Vehicle Broken-Down**, (37 PCN's, 0.17% of PCN's issued) similarly if the vehicle driver is able to provide evidence of vehicle break-down then the PCN must be cancelled as the driver could not reasonably be expected to move it, provided, of course, that the break-down occurred within a reasonable period of time prior to the issue of the PCN.
- vi) **Vehicle Stolen at time of Contravention**, (10 PCN's, 0.05% of PCN's issued) if the vehicle was stolen at the time when the PCN was issued then the vehicle owner cannot be held liable to pay the PCN and it must be cancelled.
- v) **Parking Adjudication**, (6 PCN's, 0.03 of PCN's issued) these PCN's are cancelled due to the independent parking adjudicator ruling in favour of the motorist at a formal appeal tribunal hearing.

# c) Mitigation (299 PCN's, 1.41% of PCN's issued)

1.41% of PCN's issued were cancelled because there were exceptional compelling reasons why, in the particular circumstances of the case, the PCN should be cancelled.

# d) Other Cancellations (274 PCN's, 1.29% of PCN's issued)

Of the remaining cancellations only 155 PCN's (0.73% of PCN's issued) were due to issuing mistakes on the part of the Parking Attendants, and 68 PCN's (0.32% of PCN's issued) were cancelled due to administrative omissions, legal discrepancies and IT problems. A further 51 PCN's (0.24% of PCN's issued) are due to the signs and lines being either missing or of unenforceable quality.

#### **PCN Enforcement Policy**

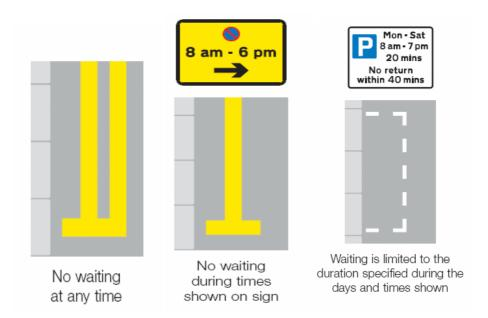
In accordance with the Council's policy of transparency in parking enforcement, and reasonableness and proportionality when dealing with correspondence, the PCN enforcement policy is shown below. It has also been published on the Council website and in a leaflet entitled 'Got a Parking Ticket? What to do Now', which is available from the Parking Reception at 9 St Leonard's Place.

- We will normally cancel the first PCN that you receive if you have a
   valid ticket or permit but you forgot to display it in your vehicle, it fell
   off the windscreen, was displayed with the details face down, or
   because the Parking Attendant was not able to validate it due to it not
   being clearly visible. However, any further PCN's that are issued within
   12 months of the first one may not be cancelled.
- The above also applies to disabled badge holders. However, if you have parked where you are not allowed to use the disabled badge (for example where a loading ban is in place or on a taxi rank), the PCN will not normally be cancelled. If you are unsure where the disabled badge is valid please see your blue badge information leaflet or seek advice from the parking office.
- Medical illness or injury If you were delayed or needed to park urgently due to illness or injury the PCN will usually be cancelled provided that medical evidence, such as a doctor's letter, of a temporary or permanent condition that is consistent with the circumstances, is produced. If you are delayed due to a hospital or dental appointment that overran this is not usually a good enough reason as it is reasonably foreseeable to expect a delay when visiting a hospital or the dentist.
- Vehicle breakdown If you are prevented from moving your vehicle due to vehicle breakdown, the PCN will normally be cancelled provided that evidence of vehicle breakdown is produced. This could be an invoice for repairs to the vehicle, or a receipt for parts, or a recovery sheet from a breakdown service. However, you will be expected to have made arrangements to repair or remove your vehicle within a reasonable period of time. 'Vehicle breakdown' does not include circumstances where the motorist is at fault for not maintaining the vehicle correctly, for example by running out of petrol, oil or water.
- Crime If you have been a victim of crime, for example, your vehicle
  was stolen when the PCN was issued or you were delayed through
  reporting a crime to the police, then the PCN will normally be cancelled
  if you produce a Police Incident Number.
- Signs and Markings If the signs and/or markings are missing or inconsistent with each other, or not visible, or are unreadable at the

time when you parked, the PCN will be cancelled. However, if the yellow lines or other markings are faded, or partly eroded, but it remains clear what the restriction is, then the PCN will probably not be cancelled. Parking Attendants are instructed to check that the signs and lines are correct before issuing a PCN.

- Machine faults If the parking payment machine is not working then
  the PCN will be cancelled. However, it is important you always follow
  carefully the instructions on the machine and tariff boards. If someone
  tells you that the machine is not working please do not assume that
  they are correct, try it yourself.
- Emergencies If you are able to provide reasonable evidence of an emergency such as an accident or police incident report then the PCN will be cancelled.
- Delays If you could not return to your vehicle due to circumstances that were entirely unforeseen, unavoidable and beyond your control and this is supported by appropriate evidence, the PCN may be cancelled.
- Mitigating Circumstances there will be occasions where, although the PCN was correctly issued, there are mitigating circumstances that the Council must take into consideration when reaching a decision. The Council has a duty to act fairly and proportionately and should exercise discretion sensibly and reasonably and endeavour to reach its decisions with a high degree of open-minded impartiality and by the application of the principles of natural justice and fairness. It should also be borne in mind that the motorist has a right of appeal against the Council's decision to the Parking Adjudicator (in law a tribunal) and the adjudicator will expect the Council to have acted fairly and reasonably when considering mitigation. Where a parking contravention has taken place but the adjudicator considers that the enforcement authority should have used its discretion to waive the PCN, the adjudicator may refer the case back to the Council for reconsideration.
- Loading and unloading there is an exemption to some of the parking restrictions if you are loading or unloading. A full explanation of what may be considered to be loading or unloading is shown below:

Waiting restrictions indicated by yellow lines apply to the carriageway, pavement and verge. Double yellow lines mean no waiting at any time, unless there are signs that specifically indicate seasonal restrictions. The times at which the restrictions apply, other than for double yellow lines, are shown on nearby plates or on entry signs to controlled parking zones. If no days are shown on the signs the restrictions are in force every day including Sundays and Bank Holidays. White bay markings and upright signs indicate where parking is allowed.



There is an exemption to the parking restrictions if a motorist is loading or unloading goods on street. However, to qualify for loading/unloading the activity has to meet certain criteria. A useful acronym for this is **CHART** e.g.

Continuous - the motorist should not break off the activity of loading/unloading to have a cup of tea or a cigarette etc. However, this does not infer that such activities as completing paperwork or locating the goods in the premises are not part of the loading/unloading process. Each case will be treated on its own merits and all circumstances will be taken into account.

Heavy Goods - the goods that are being loaded/unloaded must be of such burden of weight or bulk that they cannot reasonably be conveyed otherwise than by means of a vehicle. The goods must be of a type that cannot easily be carried by one person in one trip. Having said that, in some circumstances 'goods' may be an aggregate of several small or lightweight items when delivered in the course of a trade or business (see Delivery and Collection below).

Shopping may be classed as goods but a vehicle is not covered by a loading exemption if the goods concerned have not been purchased prior to the waiting action. It is not lawful for a vehicle to wait whilst a purchase is made irrespective of the type of goods involved. The exemption does not cover

choosing the goods i.e. the process of shopping, but it would apply while the goods are being put into a vehicle.

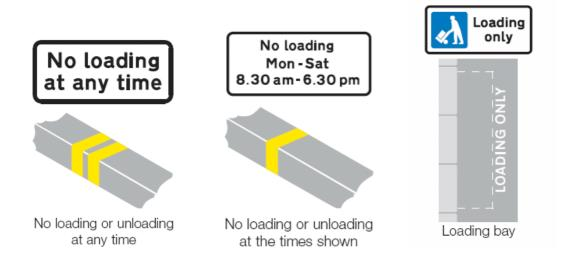
Adjacent - the vehicle must be parked adjacent to where the loading activity is occurring. If the vehicle were parked in another street more than 50 metres away, it would be difficult to argue that it was adjacent. The vehicle does not have to be a goods vehicle, but it must be necessary for the activity and not merely convenient to use a vehicle.

Reasonable - For example; unloading vast quantities of goods and taking all day to do it would not be considered reasonable. Where the loading/unloading is likely to take a long time and cause a lot of disruption the Council should be notified prior to the loading taking place to enable arrangements to be made to try and accommodate it.

Timely - the loading should be completed as quickly as possible.

The Parking Attendants are instructed to observe vehicles that are parked on yellow lines for 5 minutes in order to establish whether any loading/unloading is taking place from, or to, the vehicle. If they do not observe any activity taking place within those 5 minutes they will issue a PCN. If a motorist, therefore, is loading/unloading they should be advised not to leave the vehicle unattended for more than 5 minutes.

There are also certain areas and times when loading/unloading is not allowed at all. In such cases signs and kerb markings should be in place to indicate this (see below).



Yellow marks on the kerb at the edge of the carriageway indicate that loading or unloading is prohibited at the times shown on the nearby black and white plates. You may stop while passengers board or alight. If no days are indicated on the signs the restrictions are in force every day including Sundays and Bank Holidays. Always check the time shown on the plates.

Lengths of road reserved for vehicles loading and unloading are indicated by a white 'bay' marking with the words 'Loading Only' and a sign with the white on blue 'trolley' symbol. This sign also shows whether loading and unloading is restricted to goods vehicles and the times at which the bay can be used. If no times or days are shown it may be used at any time. Vehicles may not park here if they are not loading or unloading.

#### **Delivery and Collection**

If the delivery is being carried out in the course of a trade or business, as compared to a private delivery, it will usually fall within the meaning of 'delivering and collecting goods', even if the size and weight of one item of the 'goods' is small in itself, for example a milk delivery float. The point is illustrated easily by multiple deliveries, but it also applies to one-off deliveries too. Deliveries of small items in the course of business are permitted but it should be borne in mind that the smaller and lighter the goods, the shorter the time needed to deliver. There may be a greater evidential burden on the driver to prove that he took no longer than was necessary if there was a lengthy absence from the vehicle.

The use of a vehicle, merely because it is more convenient than carrying goods, is not normally sufficient reason for the exemption to apply. However, all commercial deliveries have more to them than mere convenient use of a vehicle, as there are obvious considerations of time and money involved. Drivers involved in commercial deliveries should be able to provide some form of supporting evidence if required. The driver does not have to prove that it was necessary to park where he did. He may, however, have to prove that he did not park for longer than was necessary.

The delivery process applies to the completion of paperwork, which is **reasonably** required, e.g. delivery note, obtaining a signature.

There may also be some other form of delay such as: papers not ready, people cannot be found, and goods need to be located. The driver will be covered for unexpected delays, but it will be difficult for him to argue that the process was still continuing if he goes for refreshment or starts another job. The driver should be allowed a reasonable time while goods are being located, but this is not an automatic exemption covering however long it takes, a judgment has to be made on whether the time taken was reasonable.

Parking while investigating whether or not there are goods to be collected is not covered, unless the driver can reasonably expect that there are goods there but then finds out that there are none, e.g. a prior appointment or a regular round, rather than a canvassing situation.

Although the delays mentioned above are allowed, selecting or choosing goods is specifically excluded. The goods must have been pre-ordered or collection pre-arranged.

#### **Objections and Representations**

An objection is an informal challenge to the Council about the issue of a PCN that is made following the issue of the PCN. A representation is a formal challenge, in accordance with the 1991 Road Traffic Act, to the issue of a PCN, which is received following the issue of a Notice to Owner (NtO). The NtO is a legal document and the purpose of it is to let the owner of the vehicle know that a PCN is outstanding. It explains where and when the PCN was issued, what it was issued for, how much is payable and that the charge may increase if payment is not received. However, its most important purpose is to allow the vehicle owner to make representations to the Council as to why they believe the PCN was incorrectly issued. The owner of the vehicle can decide whether to pay or make a representation.

Only when a representation is rejected may a motorist appeal to the Traffic Penalty Tribunal for an independent decision. The grounds upon which a representation may be made are limited by law but any representations or objections that are received will be fully considered, reasonably and in accordance with the Council's appeal protocols and cancellation policy.

In the year 2007/08 the Council dealt with a total of 4,932 objections and 1,740 representations. This meant that over 25% of all PCN's issued resulted in some form of a challenge against issue. A representation usually results from the rejection of an initial objection but this is not always the case and about a quarter of representations are made without any previous correspondence having been received.

Of the 1,740 representations 11 reached the point of an appeal case before an Adjudicator of the Traffic Penalty Tribunal, which is only 0.05% of the number of PCN's issued. The national average is 0.29%. This clearly reflects the Council policy of whenever possible attempting to resolve disputes at the earliest point in the PCN processing procedure. This involves answering all queries and problems promptly and fully so that motorists, whilst not necessarily agreeing with the decision that is made, can understand the reasons for that decision. At all times motorists are kept fully aware of the next stage of the procedure and of their legal right to appeal to a Parking Adjudicator at the Traffic Penalty Tribunal should they decide to do so. Extensive information about the PCN processing procedure is available on the Council website and in leaflets that are available at the Parking Office Reception at St Leonard's Place. The policy with regard to dealing with objections and representations is one of fairness and transparency at all times.

Of the eleven cases that were considered by adjudicators six were allowed.

If a penalty charge remains unpaid after the processing procedure is exhausted, or it has been ignored by the vehicle owner, the Council may issue a 'Charge Certificate' to the owner. The Charge Certificate increases the

penalty charge by 50% and allows 21 days for payment, beginning with the date of posting.

After the 21 days expires, if payment has not been received, the Council may register the charge with the Traffic Enforcement Centre (TEC) at Northampton County Court to recover the unpaid charge. The TEC is part of the County Court based at Northampton that deals with the registration of debts from England and Wales for all unpaid PCNs. Once the outstanding charge has been registered the Council can send an 'Order for Recovery' to the vehicle owner.

If the outstanding amount has not been paid after 21 days, from the service of the Order for Recovery, the Council can request authority from the TEC to use a certificated bailiff to recover the outstanding penalty charge. This is done by the Council passing a legal document called a 'Warrant of Execution' to a certificated bailiff for them to take proceedings to recover the outstanding penalty charge.

Table 6 summarises the number of the documents that were issued and received by the Parking Services team during 2007/08.

**Table 7 – PCN Correspondence Summary** 

	07/08	% of PCN's Issued
PCN's Issued	21,256	1000.00
Objections Received	4,932	23
Objections Accepted	2,693	13
Objections Rejected	2,239	11
NtO's Issued	5,709	27
Representations Received	1,740	8
Representations Accepted	1,399	6
Representations Rejected	341	2
Appeals to Traffic Penalty Tribunal	11	0.05
Appeals Allowed by Adjudicator	6	0.03
Charge Certificates Issued	2,518	12
Charge Certificates Paid	618	3
Order for Recovery Issued	2,056	10
Order for Recovery Paid	207	1
Warrants Passed to Bailiffs	1,298	6
Warrants Paid	291	1

# 5. Financial Performance 2007/08

# **Parking Services budget**

Table 8 below gives a breakdown of the Parking Budget and year end outturn.

Table 8 – Parking Budget Breakdown

INCOME (Gross)	Budget	Outturn
	£	
Residents Parking	-559,000	-626,646
Short Stay Car Parks	-2,068,350	-2,132,630
Standard Stay Car Parks	-3,776,480	-3,715,597
Coach Parks	-41,300	-59,845
Penalty Charges	-761,740	-613,378
On Street	-507,200	-481,254
Season Tickets & Passes	-81,300	-147,760
Other Services	-15,170	-19,870
Total	-7,810,540	-7,796,980
EXPENDITURE (Gross)		
Enforcement	836,310	836,787
Administration	736,820	705,065
Security	277,470	244,467
Car Park Expenditure	2,249,140	2,247,055
Respark New Schemes	13,000	17,773
	4,112,740	4,051,147
Respark K081	19,190	2,078
Total	4,131,930	4,053,225
Balance to council fund	-3,678,610	-3,743,755

The out turn position is shown diagrammatically in the two charts below:

Chart 2 - Parking Income

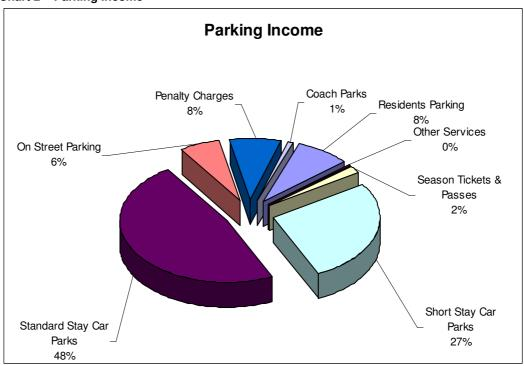
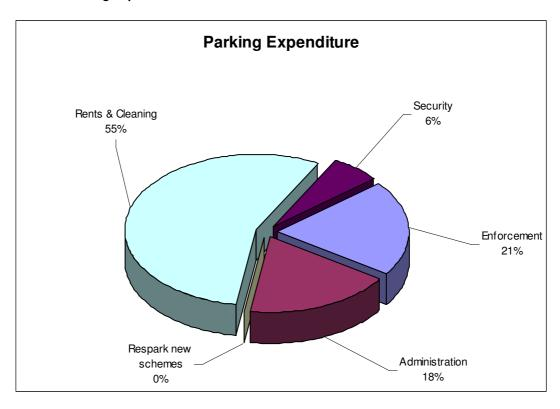


Chart 3 - Parking Expenditure



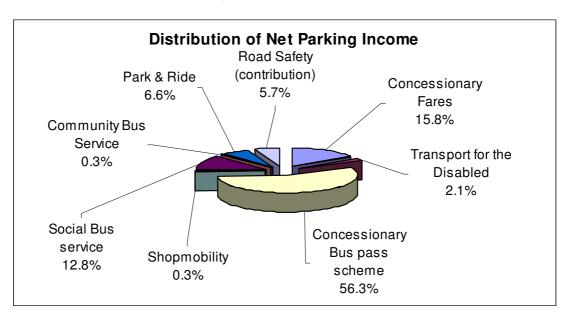
#### Distribution of balance to council fund

The balance to the council fund (of £3,910,977) was £65,145 (or 1.77%) higher than budgeted. This balance as is required by law, was used to deliver Transport related services. Whilst there is <u>no</u> direct financial connection as such (because, in reality, the balance effectively means that income does not have to be raised from elsewhere – such as the council tax) the vast majority of this was spent on supporting public transport within the city. To replace the nett income received as a result of the parking trading account the council tax for the city would need to increase by some 6%. Table 9 and Chart 4 below show how this surplus was used in 2007/08.

Table 9 - Allocation of Parking Income

TOTAL	£3,910,977
Road Safety (contribution)	£224,704
Park & Ride	£257,960
Community Bus Service	£11,576
Social Bus service	£499,484
Shopmobility	£13,200
Concessionary Bus pass scheme	£2,201,955
Transport for the Disabled	£83,888
Concessionary Fares	£618,210

Chart 4 - Distribution of Net Parking Income



### Residents Parking (Respark)

The Council has a long standing policy in connection with its Residents parking operation. This policy requires the service to be operated in such a way that it does not result in a cost falling upon the general charge-payers of the city. All expenditure in connection with the service must therefore be balanced by income derived from the sale of permits. Table 10 below gives the Income and Expenditure on the Respark account.

Table 10 - Residents' Parking Account

	2007/08
	£k
Income	
Permits	627
Expenditure	
Permits Admin	377
Enforcement	232
New schemes	20
Balance	-2

### **APPENDIX A**

# PCN's Issued by Car Park

	2005 - 06	2006 - 07	2007- 08	TOTALS	
CASTLE CAR PARK	3364	2892	2178	8434	
UNION TERRACE CAR PARK	1044	824	523	2391	
BOOTHAM ROW CAR PARK	936	643	655	2234	
NUNNERY LANE CAR PARK	904	636	579	2119	
PICCADILLY CAR PARK	797	677	633	2107	
MONK BAR CAR PARK	695	563	356	1614	
MARYGATE CAR PARK	622	448	486	1556	
ST LEONARDS PLACE CAR PARK	516	290	246	1052	
ST GEORGES FIELD CAR PARK	544	275	218	1037	
ESPLANADE CAR PARK	351	221	161	733	
BISHOPTHORPE ROAD CAR PARK	241	115	120	476	
PEEL STREET CAR PARK	164	145	154	463	
FOSS BANK CAR PARK	117	184	139	440	
HAYMARKET CAR PARK	95	136	103	334	
CASTLE MILLS CAR PARK	72	50	147	269	
UNION TERRACE COACH PARK	88	89	60	237	
KENT STREET CAR PARK	58	60	0	118	
GRIMSTON PARK & RIDE	22	39	3	64	
RAWCLIFFE PARK & RIDE	7	43	14	64	
ROWNTREE CAR PARK	20	29	10	59	
ASKHAM BAR PARK & RIDE	13	19	16	48	
KENT STREET COACH PARK	19	21	4	44	
EAST PARADE CAR PARK	10	6	6	22	
MONKS CROSS PARK & RIDE	2	9	5	16	
BARBICAN CAR PARK	1	0	0	1	
				_	

TOTALS 10702 8414 6816 25932

# PCN's Issued by Contravention Code 2005-06 to 2007-08

r on a issued by contravention cou						T
		_	2006/07	%		%
All Contraventions	28,467		23,418		21,256	
On Street	17,765	62	15,004	64	14,440	68
Yellow Lines & Clearways						
01 Parked where waiting restrictions apply	8,160		6,156		5,912	
02 Parked where loading restrictions apply	685		509		711	
46 Parked on a Clearway	99		60		45	
To Famou on a Gloatway	8,944	31	6,725	29	6,668	31
On Street Pay & Display	0,011	<u> </u>	0,7 20		0,000	٠.
05 Pay and Display Ticket Expired	865		824		631	
06 No valid ticket displayed	1,502		1,295		803	
07 Meter Feeding	9		1	•	1 405	7
D 11 1 D 11	2,376	8	2,120	9	1,435	7
Residents Parking						
15 No Valid Permit Displayed	4,645		4,523		4,740	
16 Parked in a Reserved Bay	17		33		39	
19 No Permit or P&D Ticket Displayed in Shared Use Bays	0		99		488	
	4,662	16	4,655	20	5,267	25
Other On-Street Contraventions						
20 Parked in a Loading gap	5		0		0	
21 Parked where parking is suspended	580		740		309	
22 Returned within one hour of leaving	2		0		5	
23 Parked in Wrong Area	106		48		32	
24 Parked Out of Bay	21		12		1	
25 Parked in a Loading Bay	0		1		9	
30 Exceeding Maximum Stay	461		261		355	
40 Parked in a Disabled Bay	283		176		153	
42 Parked in a Police Bay	9		42		58	
•	253					
45 Parked on a Taxi rank			173		128	
47 Parked on a Bus stop	50		38		12	$\vdash$
48 Parked Outside a school on zig-zag lines	12		12		7	
61 Commercial vehicle parked on a footpath	1		1		1	
	1,783	6	1,504	6	1,070	5
Off Street (Car Parks)						
73 Parked without payment	3,383		3,003		2,972	
80 Exceeding Maximum stay	3		0		1	
81 Parked In a Restricted Area	8		11		10	
82 Paid for Time Expired	5,712		4,150		3,089	
84 Meter Feeding	13		1		0	
85 Parked in a Permit Bay	166		178		233	
86 Parked Out of Bay	744		468		119	
87 Parked in a Disabled Bay	394		291		170	
91 Parked in wrong area for the class of vehicle	211		197		181	
92 Park causing an obstruction	1		4		6	
93 Parked in a car park when closed	65		82		13	
					22	
95 Parked in a car park for a purpose not allowed	2	00	29	20		20
Total Off Street	10,702	38	8,414	36	6,816	32

# **APPENDIX C**

PCN's Issued in Streets where permanent parking restrictions are in place

ARGYLE STREET       0       4       5         ARTHUR STREET       0       1       2         ASH STREET       0       1       0         ASHVILLE STREET       0       2       3         AVENUE ROAD       4       18       3         AVENUE TERRACE       35       25       15         BACK LANE-WIGGINTON       1       0       0         BACK SWINEGATE       51       114       112         BACKHOUSE STREET       11       5       18         BAILE HILL TERRACE       5       7       8         BAKER STREET       0       4       4         BALFOUR STREET       0       1       1         BALMORAL TERRACE       7       3       3         BAR LANE       48       29       23	PCN's issued in Streets where permanent parking restr	1		
ABBOT STREET  ABBOTSFORD ROAD  ABOOTSFORD ROAD  ACOMB RD/POPPLETON RD LINK  1 0 1  ACOMB RD/POPPLETON RD LINK  1 1 0 1  ACOMB ROAD  ADELAIDE STREET  0 0 0 1  AGAR STREET  27 18 24  ALBANY STREET  0 0 0 3  ALBERN STREET  1 1 1 3  ALBEMARLE ROAD  ALBERT ST/AVON HOUSE SERVICE RD  1 1 1 3  ALBERT STREET  44 355  23  ALBION STREET  44 355  23  ALBION STREET  44 355  ALBION STREET  44 355  45  ALDEATH GROVE  ALDWARK  23 17 14  ALEXANDER AVE  ALDWARK  23 17 14  ALEXANDER AVE  ALMA TERRACE  1 0 0 3  ALMA TERRACE  ALMERY TERRACE  4 1 0 0  ALMA TERRACE  4 1 1 0 0  ALMERT STREET  4 24 27  25  AMBERLEY STREET  1 1 3 3  AMBROSE STREET  1 1 3 3  AMBROSE STREET  1 1 3 3  AMBROSE STREET  1 1 4 7 10  ANORDON WAY  2 0 0  ANORDON WAY  2 0 0  ANORDON WAY  2 0 0  ANORDON WAY  ANORDON WAY  2 0 0  APOLLO COURT  ANORDON WAY  2 0 0  APOLLO STREET  1 1 3 3  ANNE STREET  1 1 4 7 10  ANORDON STREET  1 1 0 0  APOLLO STREET  1 1 1 0  APOLLO STREET  1 1 1 0  APOLLO STREET  1 1 1 0  APOLLO STREET  1 1 0 0  APOLLO STREET  1 1 1 1 1 1 1 1 1 1 1 1 1 1 1 1 1 1 1		2005 - 06	2006 - 07	2007 - 08
ABBOTSFORD ROAD ACOMB RD/POPPLETON RD LINK 1 0 1 ACOMB RD/POPPLETON RD LINK 1 1 0 1 ACOMB RD/POPPLETON RD LINK 1 1 0 1 ACOMB ROAD ADELAIDE STREET 0 0 0 1 AGAR STREET 27 18 24 ALBANY STREET 0 0 0 3 ALBEMARLE ROAD 55 16 59 ALBERT STIAVON HOUSE SERVICE RD 1 1 1 3 ALBEMARLE ROAD ALBERT STREET 44 35 23 ALBION STREET 8 7 3 ALCELINA COURT 0 1 2 ALDRETH GROVE 3 6 5 7 ALDWARK 23 17 14 ALEXANDER AVE 0 0 0 3 ALMA TERRACE ALMERY TERRACE 12 12 12 8 ALMERY TERRACE ALMERY TERRACE ALMERY TERRACE 15 2 1 AMBER STREET 1 3 3 11 11 AMY JOHNSON WAY 2 0 0 0 ARDERLEY STREET 1 3 3 11 11 AMY JOHNSON WAY 2 0 0 0 ARDERLEY STREET 1 3 3 11 AND JOHNSON WAY 2 0 0 0 ARDERLEY STREET 1 1 3 3 ANDROSE STREET 1 1 4 8 3 ANDROSE STREET 1 1 7 10 APOLLO COURT APOLLO COURT APOLLO STREET 1 1 0 4 5 ARSH STREET 1 0 4 5 ARSH STREET 1 0 1 0 APOLLO STREET 1 0 1 0 ASH STREET 1 0 0 1 0 ASH STREET 1 0 1 1 ASH STREET 1 0 1 0 ASH STREET 1 0 1 0 ASH STREET 1 0 0 1 0 ASH STREET 1 1 1 5 18 BACK LANE-WIGGINTON 1 0 0 BACK SWINEGATE 5 15 BACK LANE-WIGGINTON 1 1 0 0 BALMORAL TERRACE 5 7 8 BALMORAL TERRACE 5 7 8 BALMORAL TERRACE 5 7 8 BALMORAL TERRACE 7 8 8 BALMORAL TERRACE 7 8 8 BALMORAL TERRACE 7 7 3 3 BARLANE	ABBEY STREET	1	5	10
ACOMB RD/POPPLETON RD LINK  ACOMB ROAD  ALBERT STREET  ALBANY STREET  ALBANY STREET  ALBANY STREET  ALBANY STREET  ALBERT STREET  ALBERT STREET  ALBERT STREET  ALBERT STREET  ALBERT STREET  ALBION STREET  ALCELINA COURT  ALCELINA COURT  ALLOWARK  ALDWARK  ALLOWARK  ALLOWARK  ALLOWARK  ALLOWARK  ALLOWARY  ALBORARY  ALBERT ALLOWARY  ALBORARY  ALBERT ALLOWARY  ALLOWARY  ALLOWARY  ALLOWARY  ALLOWARY  ALLOWARY  ALLOWARY  ALBORARY  ALBORARY  ALBORARY  ALBORARY  ALBORARY  ALBORARY  ALBORARY  ARGOLLOWARY  ALBORARY  ALBORA  ALBORARY  ALBOR	ABBOT STREET	19	26	9
ACOMB ROAD ADELAIDE STREET ADELAIDE STREET AGAR STREET AGAR STREET ACAGAR STREET ALBANY STREET ALBANY STREET ALBEMARLE ROAD ALBERT STIAVON HOUSE SERVICE RD ALBERT STIAVON HOUSE SERVICE RD ALBERT STREET ALBION STREET ALCELINA COURT ACCAGAR ALMERY TERRACE ALMERY STREET ALCELINA COURT AND ACCAGAR AMBROSE STREET ALCELINA COURT AND AND ACCAGAR ACCAGAR AND ACCAGAR ACCAGAR AND ACCAGAR A	ABBOTSFORD ROAD	0	2	0
ADELAIDE STREET  AGAR STREET  AGAR STREET  ALBANY STREET  ALBEMARLE ROAD  ALBEMARLE ROAD  ALBERT ST/AVON HOUSE SERVICE RD  ALBERT STREET  ALGELINA COURT  ALGELINA COURT  ALCELINA COURT  ALEXANDER AVE  ALEXANDER AVE  ALMA TERRACE  ALMA TERRACE  ALMA TERRACE  ALME TERRACE  ALME STREET  AMBER STREET  ALMA GROVE  ALMA TERRACE  ALME TERRACE  BALE HILL TERRACE  ALME TERRA	ACOMB RD/POPPLETON RD LINK	1	0	1
AGAR STREET  ALBANY STREET  ALBANY STREET  ALBANY STREET  ALBEMARLE ROAD  ALBERT ST/AVON HOUSE SERVICE RD  ALBERT STREET  ALCELINA COURT  ALCELINA COURT  ALCELINA COURT  ALCELINA COURT  ALLEXANDER AVE  ALLEXANDER  AL	ACOMB ROAD	15	13	8
ALBANY STREET  ALBEMARLE ROAD  ALBEMARLE ROAD  ALBERT ST/AVON HOUSE SERVICE RD  ALBERT STREET  ALBERT STREET  ALBION STREET  ALBION STREET  ALDERH GROVE  ALDWARK  ALEXANDER AVE  ALEXANDER AVE  ALMERY TERRACE  ALMERY TERRACE  ALMERY TERRACE  ALMER STREET  AMBER STREET  AMBER STREET  AMBERLEY STREET  AMBERLEY STREET  AMBERLEY STREET  AMBERLEY STREET  AMBERLEY STREET  ANDIEN ANDIEN AND ANDIEN AND ANDIEN AND AND AND AND AND AND AND AND AND AN	ADELAIDE STREET	0	0	1
ALBEMARLE ROAD  ALBERT ST/AVON HOUSE SERVICE RD  ALBERT STREET  ALBON STREET  ALCELINA COURT  ALDONARK  ALEXANDER AVE  ALMA GROVE  ALMA TERRACE  ALMA TERRACE  ALMERY TERRACE  ALMERY TERRACE  ALMBER STREET  AMBER STREET  AMBER STREET  AMBER STREET  AMBON WAY  ANCRESS WALK  ANCROFT CLOSE  ANNE STREET  APOLLO COURT  APOLLO STREET  APOLLO STREET  APOLLO STREET  APOLLO STREET  APOLLO STREET  ARTHUR STREET  ARSHYLLE STREET  ANSHYLLE STREET  ANSHYLLE STREET  ANSHYLLE STREET  ANSHYLLE STREET  AND A CARBON ANSHYLLE STREET  ARY JOHNSON WAY  ANCRESS WALK  APOLLO STREET  APOLLO STREET  APOLLO STREET  ARY JOHNSON ANSHYLLE STREET  APOLLO STREET  APOLLO STREET  APOLLO STREET  APOLLO STREET  ARY JOHNSON ANSHYLLE STREET  ARY JOHNSON ANSHYLLE STREET  APOLLO STREET  APOLLO STREET  APOLLO STREET  ARY JOHNSON ANSHYLLE	AGAR STREET	27	18	24
ALBERT ST/AVON HOUSE SERVICE RD  ALBERT STREET  ALBION STREET  ALBION STREET  ALCELINA COURT  ALCELINA COURT  ALCELINA COURT  ALCELINA COURT  ALLEANDER AVE  ALLEANDER  ALLEANDER AVE  ALLEANDER AVE  ALLEANDER AVE  ALLEANDER AVE  ALL	ALBANY STREET	0	0	3
ALBERT STREET	ALBEMARLE ROAD	55	16	59
ALBION STREET  ALCELINA COURT	ALBERT ST/AVON HOUSE SERVICE RD	1	1	3
ALCELINA COURT ALDRETH GROVE ALDWARK ALEXANDER AVE ALEXANDER AVE ALEXANDER AVE ALMA GROVE ALMA TERRACE ALMA TERRACE ALMERY TERRACE ALMERY TERRACE ALMERY TERRACE ALMERY STREET AMBER STREET AMBER STREET AMBROSE STREET	ALBERT STREET	44	35	23
ALDRETH GROVE  ALDWARK  ALEXANDER AVE  ALEXANDER  ANDER ALEXANDER  ANDRE ALEXANDER  ANDRE ALEXANDER  ALEXANDER	ALBION STREET	8	7	3
ALDWARK ALEXANDER AVE ALEXANDER AVE ALEXANDER AVE ALMA GROVE ALMA TERRACE 11 0 0 ALMA TERRACE 12 12 8 ALMERY TERRACE 6 2 4 ALNE TERRACE 15 2 1 AMBER STREET 24 27 25 AMBERLEY STREET 1 3 311 111 AMY JOHNSON WAY 2 0 0 ANCRESS WALK 10 9 7 ANCROFT CLOSE 4 8 8 3 ANNE STREET 14 7 10 APOLLO COURT 2 3 0 APOLLO STREET 2 4 2 ARGYLE STREET 0 1 2 ARGYLE STREET 0 1 0 APOLLO STREET 0 1 0 ARSH STREET 0 1 0 ASH STREET 0 1 1 0 ASH STREET 0 1 0 ASH STREET 0 1 0 ASH STREET 0 1 1 0 ASH STREET 1 1 5 18 BALE HILL TERRACE 5 7 8 BALE ALE STREET 0 4 4 BALFOUR STREET 0 1 1 BALMORAL TERRACE 7 3 3 BAR LANE	ALCELINA COURT	0	1	2
ALEXANDER AVE 0 0 0 3 ALMA GROVE 1 0 0 0 ALMA TERRACE 12 12 12 8 ALMERY TERRACE 6 2 4 ALNE TERRACE 15 2 1 AMBER STREET 24 27 25 AMBERLEY STREET 1 3 11 11 AMY JOHNSON WAY 2 0 0 ANCRESS WALK 10 9 7 ANCRESS WALK 10 9 7 ANCROFT CLOSE 4 8 3 ANNE STREET 14 7 10 APOLLO COURT 2 3 0 APOLLO STREET 2 3 0 ARTHUR STREET 0 1 2 4 2 ARGYLE STREET 0 1 4 7 10 APOLLO STREET 0 1 1 3 3 3 ARTHUR STREET 0 1 1 4 7 10 APOLLO STREET 0 1 1 2 ASH STREET 0 1 1 2 ASH STREET 0 1 1 2 ASH STREET 0 1 1 0 0 BACK SWINEGATE 1 1 1 1 5 18 BALE HILL TERRACE 5 7 8 BALE ANE STREET 0 1 1 1 BALMORAL TERRACE 7 3 3 3 BAR LANE 48 29 23	ALDRETH GROVE	3	6	5
ALMA GROVE 1 0 0  ALMA TERRACE 12 12 8  ALMERY TERRACE 6 2 4  ALNE TERRACE 15 2 1  AMBER STREET 24 27 25  AMBERLEY STREET 1 3 311 111  AMY JOHNSON WAY 2 0 0  ANCRESS WALK 10 9 7  ANCROFT CLOSE 4 8 8 3  ANNE STREET 1 14 7 10  APOLLO COURT 2 3 0  APOLLO STREET 2 4 2  ARGYLE STREET 0 1 2 3 0  APOLLO STREET 0 1 4 7 10  APOLLO STREET 0 1 5 10  APOLLO STREET 0 1 6 5 1 10  APOLLO STREET 0 1 7 1 0  APOLLO STREET 0 1 1 0 0 1 0  ASHVILLE STREET 0 1 0 1 0  ASHVILLE STREET 0 0 1 0  BACK LANE-WIGGINTON 1 0 0  BACK SWINEGATE 5 1 114 112  BACK HOUSE STREET 5 1 1 1 5 18  BALE HILL TERRACE 5 7 8  BALE HILL TERRACE 5 7 8  BALE BALE FURDER 1 1 1 1 1 1 1 1 1 1 1 1 1 1 1 1 1 1 1	ALDWARK	23	17	14
ALMA TERRACE  ALMERY TERRACE  ALMERY TERRACE  ALNE TERRACE	ALEXANDER AVE	0	0	3
ALMERY TERRACE ALNE TERRACE ALNE TERRACE ALNE TERRACE  ALNE TERRACE  ALNE TERRACE  ALNE TERRACE  ALNE TERRACE  ALNE TERRACE  AMBER STREET  AMBER STREET  AMBER STREET  AMBERS STREET  AMBERS STREET  AMBERS STREET  AMBERS STREET  AMY JOHNSON WAY  ANY JOHNSON WAY  AMY JOHNSON WAY  ANY JOHNSON WAY  AMY JOHNSON WAY  ANY JOHNSON WAY	ALMA GROVE	1	0	0
ALNE TERRACE 15 2 1  AMBER STREET 24 27 25  AMBERLEY STREET 1 3 3  AMBROSE STREET 3 11 11  AMY JOHNSON WAY 2 0 0  ANCRESS WALK 10 9 7  ANCROFT CLOSE 4 8 3  ANNE STREET 14 7 10  APOLLO COURT 2 3 0  APOLLO STREET 2 4 2  ARGYLE STREET 0 4 5  ARTHUR STREET 0 1 2  ASH STREET 0 1 0  ASHVILLE STREET 0 1 0  AVENUE ROAD 4 18 3  AVENUE TERRACE 35 25 15  BACK LANE-WIGGINTON 1 0 0  BACK SWINEGATE 51 114 112  BACKHOUSE STREET 1 0 4 4  BALFOUR STREET 0 4 4  BALFOUR STREET 1 1 5 18  BAKER STREET 0 4 4  BALFOUR STREET 0 4 4  BALFOUR STREET 0 1 1 1 1 1 1 1 1 1 1 1 1 1 1 1 1 1 1	ALMA TERRACE	12	12	8
AMBER STREET       24       27       25         AMBERLEY STREET       1       3       3         AMBROSE STREET       3       11       11         AMY JOHNSON WAY       2       0       0         ANCRESS WALK       10       9       7         ANCROFT CLOSE       4       8       3         ANNE STREET       14       7       10         APOLLO COURT       2       3       0         APOLLO STREET       2       4       2         ARGYLE STREET       0       4       5         ARTHUR STREET       0       1       2         ASH STREET       0       1       0         ASHVILLE STREET       0       1       0         AVENUE ROAD       4       18       3         AVENUE TERRACE       35       25       15         BACK LANE-WIGGINTON       1       0       0         BACK SWINEGATE       51       114       112         BACKHOUSE STREET       11       5       18         BAKER STREET       0       4       4         BALFOUR STREET       0       1       1         BALMORAL	ALMERY TERRACE	6	2	4
AMBERLEY STREET       1       3       3         AMBROSE STREET       3       11       11         AMY JOHNSON WAY       2       0       0         ANCRESS WALK       10       9       7         ANCROFT CLOSE       4       8       3         ANNE STREET       14       7       10         APOLLO COURT       2       3       0         APOLLO STREET       2       4       2         ARGYLE STREET       0       4       5         ARTHUR STREET       0       1       2         ASH STREET       0       1       0         ASHVILLE STREET       0       1       0         AVENUE ROAD       4       18       3         AVENUE TERRACE       35       25       15         BACK LANE-WIGGINTON       1       0       0         BACK SWINEGATE       51       114       112         BACKHOUSE STREET       11       5       18         BAKER STREET       0       4       4         BAKER STREET       0       4       4         BALFOUR STREET       0       1       1         BALMORAL TE	ALNE TERRACE	15	2	1
AMBROSE STREET       3       11       11         AMY JOHNSON WAY       2       0       0         ANCRESS WALK       10       9       7         ANCROFT CLOSE       4       8       3         ANNE STREET       14       7       10         APOLLO COURT       2       3       0         APOLLO STREET       2       4       2         ARGYLE STREET       0       4       5         ARTHUR STREET       0       1       2         ASH STREET       0       1       0         ASHVILLE STREET       0       1       0         AVENUE ROAD       4       18       3         AVENUE TERRACE       35       25       15         BACK LANE-WIGGINTON       1       0       0         BACK SWINEGATE       51       114       112         BACKHOUSE STREET       11       5       18         BAKER STREET       0       4       4         BALFOUR STREET       0       1       1         BALFOUR STREET       0       1       1         BALMORAL TERRACE       7       3       3         BALMORAL	AMBER STREET	24	27	25
AMY JOHNSON WAY       2       0       0         ANCRESS WALK       10       9       7         ANCROFT CLOSE       4       8       3         ANNE STREET       14       7       10         APOLLO COURT       2       3       0         APOLLO STREET       2       4       2         ARGYLE STREET       0       4       5         ARTHUR STREET       0       1       2         ASH STREET       0       1       0         ASHVILLE STREET       0       2       3         AVENUE ROAD       4       18       3         AVENUE TERRACE       35       25       15         BACK LANE-WIGGINTON       1       0       0         BACK SWINEGATE       51       114       112         BACKHOUSE STREET       11       5       18         BAILE HILL TERRACE       5       7       8         BAKER STREET       0       4       4         BALHOUR STREET       0       1       1         BALHORAL TERRACE       7       3       3         BARL ANE       29       23	AMBERLEY STREET	1	3	3
ANCRESS WALK ANCROFT CLOSE 4 8 3 ANNE STREET 14 7 10 APOLLO COURT 2 3 0 APOLLO STREET 2 4 2 ARGYLE STREET 0 1 2 ARTHUR STREET 0 1 2 ASH STREET 0 1 0 ASHVILLE STREET 0 0 1 0 ASHVILLE STREET 0 0 2 3 AVENUE ROAD 4 18 3 AVENUE TERRACE 35 25 15 BACK LANE-WIGGINTON 1 0 0 BACK SWINEGATE 51 114 112 BACKHOUSE STREET 11 5 18 BAILE HILL TERRACE 5 7 8 BAKER STREET 0 4 4 BALFOUR STREET 0 1 1 BALMORAL TERRACE 7 3 3 BAR LANE 48 29 23	AMBROSE STREET	3	11	11
ANCROFT CLOSE	AMY JOHNSON WAY	2	0	0
ANNE STREET       14       7       10         APOLLO COURT       2       3       0         APOLLO STREET       2       4       2         ARGYLE STREET       0       4       5         ARTHUR STREET       0       1       2         ASH STREET       0       1       0         ASHVILLE STREET       0       2       3         AVENUE ROAD       4       18       3         AVENUE TERRACE       35       25       15         BACK LANE-WIGGINTON       1       0       0         BACK SWINEGATE       51       114       112         BACKHOUSE STREET       11       5       18         BAILE HILL TERRACE       5       7       8         BAKER STREET       0       4       4         BALFOUR STREET       0       1       1         BALMORAL TERRACE       7       3       3         BAR LANE       48       29       23	ANCRESS WALK	10	9	7
APOLLO COURT       2       3       0         APOLLO STREET       2       4       2         ARGYLE STREET       0       4       5         ARTHUR STREET       0       1       2         ASH STREET       0       1       0         ASHVILLE STREET       0       2       3         AVENUE ROAD       4       18       3         AVENUE TERRACE       35       25       15         BACK LANE-WIGGINTON       1       0       0         BACK SWINEGATE       51       114       112         BACKHOUSE STREET       11       5       18         BAILE HILL TERRACE       5       7       8         BAKER STREET       0       4       4         BALFOUR STREET       0       1       1         BALMORAL TERRACE       7       3       3         BAR LANE       48       29       23	ANCROFT CLOSE	4	8	3
APOLLO STREET       2       4       2         ARGYLE STREET       0       4       5         ARTHUR STREET       0       1       2         ASH STREET       0       1       0         ASHVILLE STREET       0       2       3         AVENUE ROAD       4       18       3         AVENUE TERRACE       35       25       15         BACK LANE-WIGGINTON       1       0       0         BACK SWINEGATE       51       114       112         BACKHOUSE STREET       11       5       18         BAILE HILL TERRACE       5       7       8         BAKER STREET       0       4       4         BALFOUR STREET       0       1       1         BALMORAL TERRACE       7       3       3         BAR LANE       48       29       23	ANNE STREET	14	7	10
ARGYLE STREET       0       4       5         ARTHUR STREET       0       1       2         ASH STREET       0       1       0         ASHVILLE STREET       0       2       3         AVENUE ROAD       4       18       3         AVENUE TERRACE       35       25       15         BACK LANE-WIGGINTON       1       0       0         BACK SWINEGATE       51       114       112         BACKHOUSE STREET       11       5       18         BAILE HILL TERRACE       5       7       8         BAKER STREET       0       4       4         BALFOUR STREET       0       1       1         BALMORAL TERRACE       7       3       3         BAR LANE       48       29       23	APOLLO COURT	2	3	0
ARTHUR STREET       0       1       2         ASH STREET       0       1       0         ASHVILLE STREET       0       2       3         AVENUE ROAD       4       18       3         AVENUE TERRACE       35       25       15         BACK LANE-WIGGINTON       1       0       0         BACK SWINEGATE       51       114       112         BACKHOUSE STREET       11       5       18         BAILE HILL TERRACE       5       7       8         BAKER STREET       0       4       4         BALFOUR STREET       0       1       1         BALMORAL TERRACE       7       3       3         BAR LANE       48       29       23	APOLLO STREET	2	4	2
ASH STREET       0       1       0         ASHVILLE STREET       0       2       3         AVENUE ROAD       4       18       3         AVENUE TERRACE       35       25       15         BACK LANE-WIGGINTON       1       0       0         BACK SWINEGATE       51       114       112         BACKHOUSE STREET       11       5       18         BAILE HILL TERRACE       5       7       8         BAKER STREET       0       4       4         BALFOUR STREET       0       1       1         BALMORAL TERRACE       7       3       3         BAR LANE       48       29       23	ARGYLE STREET	0	4	5
ASHVILLE STREET  ASHVILLE STREET  AVENUE ROAD  AVENUE TERRACE  BACK LANE-WIGGINTON  BACK SWINEGATE  BACKHOUSE STREET  BAILE HILL TERRACE  BAKER STREET  BALFOUR STREET  BALFOUR STREET  BALMORAL TERRACE  BAR LANE  O  2  3  3  3  3  3  3  3  3  3  3  3  3	ARTHUR STREET	0	1	2
AVENUE ROAD       4       18       3         AVENUE TERRACE       35       25       15         BACK LANE-WIGGINTON       1       0       0         BACK SWINEGATE       51       114       112         BACKHOUSE STREET       11       5       18         BAILE HILL TERRACE       5       7       8         BAKER STREET       0       4       4         BALFOUR STREET       0       1       1         BALMORAL TERRACE       7       3       3         BAR LANE       48       29       23	ASH STREET	0	1	0
AVENUE TERRACE       35       25       15         BACK LANE-WIGGINTON       1       0       0         BACK SWINEGATE       51       114       112         BACKHOUSE STREET       11       5       18         BAILE HILL TERRACE       5       7       8         BAKER STREET       0       4       4         BALFOUR STREET       0       1       1         BALMORAL TERRACE       7       3       3         BAR LANE       48       29       23	ASHVILLE STREET	0	2	3
BACK LANE-WIGGINTON       1       0       0         BACK SWINEGATE       51       114       112         BACKHOUSE STREET       11       5       18         BAILE HILL TERRACE       5       7       8         BAKER STREET       0       4       4         BALFOUR STREET       0       1       1         BALMORAL TERRACE       7       3       3         BAR LANE       48       29       23	AVENUE ROAD	4	18	3
BACK SWINEGATE       51       114       112         BACKHOUSE STREET       11       5       18         BAILE HILL TERRACE       5       7       8         BAKER STREET       0       4       4         BALFOUR STREET       0       1       1         BALMORAL TERRACE       7       3       3         BAR LANE       48       29       23	AVENUE TERRACE	35	25	15
BACKHOUSE STREET       11       5       18         BAILE HILL TERRACE       5       7       8         BAKER STREET       0       4       4         BALFOUR STREET       0       1       1         BALMORAL TERRACE       7       3       3         BAR LANE       48       29       23	BACK LANE-WIGGINTON	1	0	0
BAILE HILL TERRACE       5       7       8         BAKER STREET       0       4       4         BALFOUR STREET       0       1       1         BALMORAL TERRACE       7       3       3         BAR LANE       48       29       23	BACK SWINEGATE	51	114	112
BAKER STREET       0       4       4         BALFOUR STREET       0       1       1         BALMORAL TERRACE       7       3       3         BAR LANE       48       29       23	BACKHOUSE STREET	11	5	18
BALFOUR STREET       0       1       1         BALMORAL TERRACE       7       3       3         BAR LANE       48       29       23	BAILE HILL TERRACE	5	7	8
BALMORAL TERRACE         7         3         3           BAR LANE         48         29         23	BAKER STREET	0	4	4
BAR LANE 48 29 23	BALFOUR STREET	0	1	1
	BALMORAL TERRACE	7	3	3
	BAR LANE	48	29	23
BARBERA GROVE	BARBERA GROVE	0	1	0
BARBICAN ROAD 0 1 1			1	
BARLOW STREET 0 4 0				
BARTLE GARTH 4 6 3				-
	BEACONSFIELD STREET	<b>!</b>	_	-

BECKFIELD LANE  BECKH AVENUE  BEECH AVENUE  4 1 1  BEECH GROVE  BEECH GROVE  BEECH GROVE-POPPLETON  0 0 1  BELGRAWE STREET  36 14 16  BELLE VUE STREET  12 6 5  BELLE VUE TERRACE  5 1 1  BERLE YUE TERRACE  18 10 11  BERKELEY TERRACE  18 10 11  BERWILAY STREET  20 18 15  BISHOPHILL JUNIOR  13 6 10  BISHOPHILL SNIOR  74 70 61  BISHOPHILL SNIOR  14 25 34  BISMARCK STREET  2 4 1  BLAKE STREET  2 4 1  BLAKE STREET  2 5 34  BISMARCK STREET  3 6 5  BOOTHAM CRESCENT  47 23 32  BLUE BRIDGE LANE  BOOTHAM CRESCENT  50 48 55  BOOTHAM ROW  13 2 3  BOOTHAM SOUARE  5 1 20  BOOTHAM TERRACE  33 41 33  BOOTHAM SOUARE  5 1 20  BOOTHAM TERRACE  33 41 33  BOOTHAM SOUARE  5 1 20  BOOTHAM TERRACE  33 41 33  BOOTHAM SOUARE  5 1 20  BOOTHAM SOUARE  6 1 1 1 1 1 1 1 1 1 1 1 1 1 1 1 1 1 1		2005 - 06	2006 - 07	2007 - 08
BEDERN	BECKFIELD LANE			
BEECH AVENUE		-	-	-
BEECH GROVE				
BEECH GROVE-POPPLETON   0		-	-	
BELLE VUE STREET  BELLE VUE STREET  BELLE VUE TERRACE  12 6 5  BELLE VUE TERRACE  15 1 1  BERKELEY TERRACE  BERKELEY TERRACE  BERKELEY TERRACE  BERKELEY TERRACE  BERKELEY TERRACE  BERKELEY TERRACE  BESHOPGATE STREET  20 18 15  BISHOPHILL JUNIOR  BISHOPHILL SENIOR  74 70 61  BISHOPHILL SENIOR  BISHOPHILL SENIOR  BISHOPHILL SENIOR  BISHOPHILL SENIOR  BISHOPHILL SENIOR  BISHOPTHOPE ROAD  41 25 34  BISMARCK STREET  2 4 1  BLAKE STREET  277 217 221  BLUS BLOSSOM STREET  47 23 32  BLUE BRIDGE LANE  BLOSSOM STREET  BLOSSOM STREET  BOOTHAM  17 13 26  BOOTHAM CRESCENT  50 48 55  BOOTHAM ROW  13 2 3  BOOTHAM SQUARE  BOOTHAM FERRACE  33 41 33  BOOTHAM SQUARE  BOOTHAM FERRACE  33 41 33  BORDHAM SQUARE  BOOTHAM SEREN 1 10  BOWLING GREEN LANE  1 13 10  BRIDGE LANE  1 13 10  BRIDGE LANE  1 0 1 0  BRIDGE STREET  54 33 18  BRIGGT STREET  54 33 18  BRIGGT STREET  54 33 18  BRIGGT STREET  55 1 20  BROADWAY  2 2 2 0  BROADWAY  BROADWAY WEST  1 0 0 0  BROADWAY WEST  1 0 0 0  BROADWAY WEST  1 0 0 0  BROMLEY STREET  5 6 9  BROOMLEY STREET  5 6 9  BROWNLING STREET  5 1 0 0  BROWLING STREET  5 1 0 0  BROWLING STREET  5 6 9  BROOMLEY STREET  5 6 9  BROOMLEY STREET  5 7 2 8  BROOMLEY STREET  5 1 0 0  BROOMLEY STREET  5 2 1 3  BRINKWORTH TERRACE  5 1 20  CAMBRIDGE STREET  5 2 6  CAMBRIDGE STREET  5 4 0 3  BUCKINGHAM STREET  5 5 6 9  BUCKINGHAM STREET  5 6 9  BUCKINGHAM STREET  5 6 9  BUCKINGHAM STREET  5 7 2 6  BUCKINGHAM STREET  5 9 6  BUCKINGHAM STREET  5 1 0 0  BULL LANE (OFF LAWRENCE ST)  4 0 0  CARLES STREET  5 0 0 13  1 0 0  CARLES STREET  5 0 13  1 0 0  CARLES STREET  5 0 13  1 0 0  CARLES STREET  5 0 13  CARLETON STREET  5 0 0 10  CARLES STREET  5 0 0 10  CARLES STREET  5 0 0 10  CARLES STREET  5 0				
BELLE VUE STREET  BELLE VUE TERRACE  BELLE VUE TERRACE  BELLE VUE TERRACE  BERKELEY TERRACE  BERKELEY TERRACE  BERKELEY TERRACE  BERKELEY TERRACE  BISHOPPIC TERRACE  BISHOPPIC TERRACE  BISHOPPIC TERRACE  BISHOPHILL JUNIOR  BISHOPHILL JUNIOR  BISHOPHILL SENIOR  BISHORDHIL SENIOR  BISHOPHILL SENIOR  BILLE BRIDGE LANE  BOOTHAM  BOOTHAM  BOOTHAM  BOOTHAM  BOOTHAM CRESCENT  BOOTHAM FORMA  BOOTHAM FORMA  BOOTHAM SOUARE  BOOTHAM FORMA  BOOTHAM SOUARE  BOOTHAM FORMA  BOOTHAM SOUARE  BOOTHAM FERRACE  BOOTHAM SOUARE  BOOTHAM SOUARE  BOOTHAM SOUARE  BOOTHAM SOUARE  BOOTHAM SOUARE  BOOTHAM SOUARE  BOOTHAM TERRACE  BOOTHAM SOUARE  BOOTHAM		-		-
BELLE VUE TERRACE  BERKLEY TERRACE  BERKLEY TERRACE  18 10 11  BERKELEY TERRACE  BISHOPGATE STREET  BISHOPGATE STREET  1 0 0  BISHOPHILL JUNIOR  BISHOPHILL JUNIOR  BISHOPHILL SENIOR  74 70 61  BISHOPHICH SENIOR  T74 70 61  BISHOPHICH SENIOR  BISHOPTHORPE ROAD  41 25 34  BISMARCK STREET  2 4 1  BISMARCK STREET  2 77 217 221  BLOSSOM STREET  BLUE BRIDGE LANE  BLUE BRIDGE LANE  BOOTHAM  17 13 26  BOOTHAM CRESCENT  50 48 55  BOOTHAM ROW  13 2 3  BOOTHAM SQUARE  5 1 20  BOOTHAM SQUARE  BOOTHAM SQUARE  BOOTHAM SQUARE  5 1 20  BRIDGE LANE  1 13 10  BRIDGE LANE  1 13 10  BRIDGE LANE  1 1 13 10  BRIDGE STREET  54 33 18  BRIGHT STREET  54 33 18  BRIGHT STREET  54 33 18  BRIGHT STREET  55 6 9  BROADWAY WEST  5 0 1 2  BROADWAY BEST  5 0 0 1 2  BROADWAY BEST  5 0 0 1 2  BROADWAY BEST  5 0 0 1 2  BROADWAY WEST  5 0 0 1 2  BROADWAY STREET  5 0 0 1 0  BRULL LANE (OFF LAWRENCE ST)  BULL LANE (OFF EAST PARADE)  BUCKINGHAM STREET  5 0 0 0  BURTON GREEN  0 0 1 0  BURTON GREEN  0 0 1 0  BURTON GREEN  0 0 1 4 4  CAMBERIOR STREET  4 0 0 1  BULL LANE (OFF EAST PARADE)  BUCKINGHAM STREET  5 0 0 13 1  CARLETON STREET  8 5 12  CARLETON STREET  5 0 13 1  CARLETON STREET  5 0 0 10  CARLISLE STREET SO 0 1 0  CARLETON STREET STREET SO 0 1 0  CARLISLE STREET SO 0 1 0  CARLETON STREET STREET STREET SO 0 1 0  CARLETON STREET STREET STREET STREET STREET STREET STREET STREET STREET SO 0 1 0  CARLET				
BERKELEY TERRACE         18         10         11           BEWLAY STREET         20         18         15           BISHOPGATE STREET         1         0         0           BISHOPHILL JUNIOR         13         6         10           BISHOPHICH SENIOR         74         70         61           BISHOPTHORPE ROAD         41         25         34           BLAKE STREET         277         217         2217         2217           BLASSOM STREET         47         23         32         2           BLOSSOM STREET         47         23         32         2           BOOTHAM ROW         13         2         3         3         40         33         41         33         41         33         41         33         41<				
BEWLAY STREET BISHOPGATE STREET BISHOPHILL JUNIOR BISHOPHILL JUNIOR BISHOPHILL SENIOR BISHOPTHORPE ROAD 41 25 34 BISMARCK STREET 277 217 221 BLOSSOM STREET BOOTHAM CRESCENT BOOTHAM SOUARE BOOT			-	
BISHOPGATE STREET         1         0         0           BISHOPHILL JUNIOR         13         6         10           BISHOPHILL SENIOR         74         70         61           BISHOPTHORPE ROAD         41         25         34           BISMARCK STREET         2         4         1           BLAKE STREET         277         217         221           BLOSSOM STREET         47         23         32           BLUE BRIDGE LANE         11         6         5           BOOTHAM         17         13         26           BOOTHAM ROW         13         2         3           BOOTHAM ROW         13         2         3           BOOTHAM TERRACE         33         41         33           BOOTHAM TERRACE         33         41         33           BOROUGHBRIDGE ROAD         25         6         1           BOWLING GREEN LANE         1         13         10           BRIDGE STREET         7         2         8           BRIGGS STREET         54         33         18           BRIGGS STREET         54         33         18           BRIGHT STREET         2 </td <td></td> <td></td> <td></td> <td></td>				
BISHOPHILL JUNIOR       13       6       10         BISHOPHILL SENIOR       74       70       61         BISHOPTHORPE ROAD       41       25       34         BISMARCK STREET       2       4       1         BLAKE STREET       277       217       221         BLOSSOM STREET       47       23       32         BLUE BRIDGE LANE       11       6       5         BOOTHAM       17       13       26         BOOTHAM ROW       13       2       3         BOOTHAM ROW       13       2       3         BOOTHAM RERRACE       33       41       33         BOOTHAM TERRACE       33       41       33         BOOTHAM TERRACE       33       41       33         BOOTHAM TERRACE       33       41       33         BOWLING GREEN LANE       1       13       10         BRIDGE LANE       1       13       10         BRIDGES STREET       7       2       8         BRIGGS STREET       54       33       18         BRIGGHT STREET       2       1       3         BRINKWORTH TERRACE       21       11       34				
BISHOPHILL SENIOR         74         70         61           BISHOPTHORPE ROAD         41         25         34           BISMARCK STREET         2         4         1           BLAKE STREET         277         217         221           BLUSSOM STREET         47         23         32           BLUE BRIDGE LANE         11         6         5           BOOTHAM         17         13         26           BOOTHAM CRESCENT         50         48         55           BOOTHAM ROW         13         2         3           BOOTHAM ROW         13         2         3           BOOTHAM TERRACE         33         41         33           BOOTHAM TERRACE         33         41         33           BOROUGHBRIDGE ROAD         25         6         1           BOWLING GREEN LANE         1         13         10           BRIDGE LANE         0         1         0           BRIGGS STREET         7         2         8           BRIGGS STREET         54         33         18           BRIGGS STREET         54         33         18           BRIGGS STREET         0		-		
BISHOPTHORPE ROAD         41         25         34           BISMARCK STREET         2         4         1           BLAKE STREET         277         217         221           BLOSSOM STREET         47         23         32           BLUE BRIDGE LANE         11         6         5           BOOTHAM         17         13         26           BOOTHAM ROW         13         2         3           BOOTHAM ROW         13         2         3           BOOTHAM ROW         13         2         3           BOOTHAM REPRACE         33         41         33           BOOTHAM TERRACE         33         41         33           BOOWLING GREEN LANE         1         13         10           BOULING GREEN LANE         0         1         0         1           BRIDGE STREET<				
BISMARCK STREET				-
BLAKE STREET  BLOSSOM STREET  BLOSSOM STREET  BLUE BRIDGE LANE  BOOTHAM  BOOTHAM  BOOTHAM CRESCENT  BOOTHAM ROW  BOOTHAM SQUARE  BOOTHAM ROW  BOOTHAM SQUARE  BOOTHAM SQUARE  BOOTHAM TERRACE  BRIDGE STREET  TO 1 0 0 1 0 0 0 0 0 0 0 0 0 0 0 0 0 0 0				
BLOSSOM STREET			-	-
BLUE BRIDGE LANE  BOOTHAM  17 13 26  BOOTHAM CRESCENT  50 48 55  BOOTHAM ROW  13 2 3  BOOTHAM SQUARE  5 1 20  BOOTHAM TERRACE  33 41 33  BOROUGHBRIDGE ROAD  5 1 20  BOWLING GREEN LANE  1 13 10  BRIDGE LANE  1 13 10  BRIDGE STREET  7 2 8  BRIGGS STREET  54 33 18  BRIGHT STREET  2 1 3  BROADWAY  2 2 2 0  BROADWAY WEST  5 6 9  BROWLEY STREET  5 6 9  BROWLING STREET  5 6 9  BROWLOW STREET  5 7 7 7 8  BRIGGS STREET  5 8 9  BROWNLOW STREET  5 6 9  BROWNLOW STREET  5 6 9  BROWNLOW STREET  5 7 7 7 8  BRIDGE STREET  5 8 9  BUCKINGHAM STREET  5 9 0 8 9  BUCKINGHAM STREET  5 0 8 9  BUCKINGHAM STREET  5 0 8 9  BUCKINGHAM STREET  5 0 8 9  BULL LANE (OFF LAWRENCE ST)  BULL LANE (OFF LAWRENCE ST)  BULL LANE (OFF EAST PARADE)  BURTON GREEN  5 0 0  BURTON STONE LANE  BUTON STONE LANE  BUTON STONE LANE  BUTON STONE LANE  CAMPELOS TREET  40 14 49  CAMPENON GROVE  CAMPELOS TREET  5 0 0  CARELS TREET  5 0 13 1  CARLETON STREET  5 0 13 1  CARLETON STREET  5 0 0  CARLISLE STREET	_			
BOOTHAM CRESCENT				-
BOOTHAM CRESCENT         50         48         55           BOOTHAM ROW         13         2         3           BOOTHAM SQUARE         5         1         20           BOOTHAM TERRACE         33         41         33           BOROUGHBRIDGE ROAD         25         6         1           BOWLING GREEN LANE         1         13         10           BRIDGE LANE         0         1         0           BRIDGE STREET         7         2         8           BRIGGS STREET         54         33         18           BRIGGH STREET         2         1         3           BRIGHT STREET         5         4         33         18           BRIGHT STREET         5         4         3         18           BRIGHT STREET         2         1         3         4           BROADWAY         2         2         0         0           <				
BOOTHAM ROW				
BOOTHAM SQUARE   5				
BOOTHAM TERRACE         33         41         33           BOROUGHBRIDGE ROAD         25         6         1           BOWLING GREEN LANE         1         13         10           BRIDGE LANE         0         1         0           BRIDGE STREET         7         2         8           BRIGGS STREET         54         33         18           BRIGHT STREET         2         1         3           BRINKWORTH TERRACE         21         11         34           BROADWAY         2         2         0           BROMLEY STREET         0         1         0         0           BROWK STREET         0         1         2         0           BROWNLOW STREET         31         54         51         6         9           BRUNSWICK STREET         0         8         9         9         BUCKINGHAM STREET         75         76         71         51         6         9         BULL LANE (OFF LAWRENCE ST)         4         0         0         0         0         0         0         0         0         0         0         0         0         0         0         0         0         0 <td></td> <td></td> <td></td> <td>-</td>				-
BOROUGHBRIDGE ROAD         25         6         1           BOWLING GREEN LANE         1         13         10           BRIDGE LANE         0         1         0           BRIDGE STREET         7         2         8           BRIGGS STREET         54         33         18           BRIGHT STREET         2         1         3           BRINKWORTH TERRACE         21         11         34           BROADWAY         2         2         2         0           BROADWAY WEST         1         0         0         0           BROMLEY STREET         0         1         2         2         0           BROWNLOW STREET         5         6         9         9         BROWNLOW STREET         0         8         9           BUCKINGHAM STREET         75         76         71         71         5         6         71           BULL LANE (OFF LAWRENCE ST)         4         0 <td></td> <td></td> <td>•</td> <td></td>			•	
BOWLING GREEN LANE				
BRIDGE LANE       0       1       0         BRIDGE STREET       7       2       8         BRIGGS STREET       54       33       18         BRIGHT STREET       2       1       3         BRINKWORTH TERRACE       21       11       34         BROADWAY       2       2       0         BROADWAY WEST       1       0       0         BROMLEY STREET       0       1       2         BROW STREET       5       6       9         BROWNLOW STREET       31       54       51         BRUNSWICK STREET       0       8       9         BUCKINGHAM STREET       75       76       71         BULL LANE (OFF LAWRENCE ST)       4       0       0         BULL LANE (OFF EAST PARADE)       3       0       0         BURTON GREEN       0       2       0         BURTON STONE LANE       3       5       1         BUTCHER TERRACE       5       2       6         CAMBRIDGE STREET       40       14       49         CAMESTONE GROVE       7       1       5         CAMPLESHON ROAD       4       0       0				
BRIDGE STREET       7       2       8         BRIGGS STREET       54       33       18         BRIGHT STREET       2       1       3         BRINKWORTH TERRACE       21       11       34         BROADWAY       2       2       0         BROADWAY WEST       1       0       0         BROMLEY STREET       0       1       2         BROWN STREET       5       6       9         BROWNLOW STREET       31       54       51         BRUNSWICK STREET       0       8       9         BUCKINGHAM STREET       75       76       71         BULL LANE (OFF LAWRENCE ST)       4       0       0         BULL LANE (OFF EAST PARADE)       3       0       0         BURTON GREEN       0       2       0         BURTON STONE LANE       3       5       1         BUTCHER TERRACE       5       2       6         CAMBRIDGE STREET       40       14       49         CAMERON GROVE       7       1       5         CAMPLESHON ROAD       4       0       0         CARL STREET       8       5       12			13	
BRIGGS STREET       54       33       18         BRIGHT STREET       2       1       3         BRINKWORTH TERRACE       21       11       34         BROADWAY       2       2       0         BROADWAY WEST       1       0       0         BROMLEY STREET       0       1       2         BROOK STREET       5       6       9         BROWNLOW STREET       31       54       51         BRUNSWICK STREET       0       8       9         BUCKINGHAM STREET       75       76       71         BULL LANE (OFF LAWRENCE ST)       4       0       0         BURTON (OFF EAST PARADE)       3       0       0         BURTON GREEN       0       2       0         BURTON STONE LANE       3       5       1         BUTCHER TERRACE       5       2       6         CAMBRIDGE STREET       40       14       49         CAMERON GROVE       7       1       5         CAMPLESHON ROAD       4       0       0         CARLETON STREET       50       13       1         CARLETON STREET       50       13       1 <td></td> <td></td> <td></td> <td></td>				
BRIGHT STREET       2       1       3         BRINKWORTH TERRACE       21       11       34         BROADWAY       2       2       0         BROADWAY WEST       1       0       0         BROMLEY STREET       0       1       2         BROWNLOW STREET       5       6       9         BRUNSWICK STREET       0       8       9         BUCKINGHAM STREET       75       76       71         BULL LANE (OFF LAWRENCE ST)       4       0       0         BULL LANE (OFF EAST PARADE)       3       0       0         BURTON GREEN       0       2       0         BURTON STONE LANE       3       5       1         BUTCHER TERRACE       5       2       6         CAMBRIDGE STREET       40       14       49         CAMERON GROVE       7       1       5         CAMPLESHON ROAD       4       0       0         CARLY STREET       8       5       12         CARLETON STREET       50       13       1         CARLETON STREET/CARLISLE STREET LINK RD       0       0         CARLISLE STREET       6       0 <td< td=""><td></td><td></td><td></td><td></td></td<>				
BRINKWORTH TERRACE       21       11       34         BROADWAY       2       2       0         BROADWAY WEST       1       0       0         BROMLEY STREET       0       1       2         BROOK STREET       5       6       9         BROWNLOW STREET       31       54       51         BRUNSWICK STREET       0       8       9         BUCKINGHAM STREET       75       76       71         BULL LANE (OFF LAWRENCE ST)       4       0       0         BURTON GREEN       3       0       0         BURTON GREEN       0       2       0         BUTCHER TERRACE       5       2       6         CAMBRIDGE STREET       40       14       49         CAMERON GROVE       7       1       5         CAMPLESHON ROAD       4       0       0         CARL STREET       8       5       12         CARLETON STREET       50       13       1         CARLETON STREET/CARLISLE STREET LINK RD       0       0       0         CARLISLE STREET       6       0       0			33	
BROADWAY       2       2       0         BROADWAY WEST       1       0       0         BROMLEY STREET       0       1       2         BROWNLOW STREET       5       6       9         BRUNSWICK STREET       0       8       9         BUCKINGHAM STREET       75       76       71         BULL LANE (OFF LAWRENCE ST)       4       0       0         BULL LANE (OFF EAST PARADE)       3       0       0         BURTON GREEN       0       2       0         BURTON STONE LANE       3       5       1         BUTCHER TERRACE       5       2       6         CAMBRIDGE STREET       40       14       49         CAMERON GROVE       7       1       5         CAMPLESHON ROAD       4       0       0         CARL STREET       1       0       2         CARL STREET       50       13       1         CARLETON STREET/CARLISLE STREET LINK RD       0       1       0         CARLISLE STREET       6       0       0		2	1	
BROADWAY WEST       1       0       0         BROMLEY STREET       0       1       2         BROOK STREET       5       6       9         BROWNLOW STREET       31       54       51         BRUNSWICK STREET       0       8       9         BUCKINGHAM STREET       75       76       71         BULL LANE (OFF LAWRENCE ST)       4       0       0         BULL LANE (OFF EAST PARADE)       3       0       0         BURTON GREEN       0       2       0         BURTON STONE LANE       3       5       1         BUTCHER TERRACE       5       2       6         CAMBRIDGE STREET       40       14       49         CAMERON GROVE       7       1       5         CAMPLESHON ROAD       4       0       0         CARL STREET       8       5       12         CARL STREET       1       0       2         CARLETON STREET/CARLISLE STREET LINK RD       0       1       0         CARLISLE STREET       6       0       0	BRINKWORTH TERRACE			34
BROMLEY STREET       0       1       2         BROOK STREET       5       6       9         BROWNLOW STREET       31       54       51         BRUNSWICK STREET       0       8       9         BUCKINGHAM STREET       75       76       71         BULL LANE (OFF LAWRENCE ST)       4       0       0         BULL LANE (OFF EAST PARADE)       3       0       0         BURTON GREEN       0       2       0         BURTON STONE LANE       3       5       1         BUTCHER TERRACE       5       2       6         CAMBRIDGE STREET       40       14       49         CAMERON GROVE       7       1       5         CAMPLESHON ROAD       4       0       0         CARLY STREET       8       5       12         CARL STREET       1       0       2         CARLETON STREET/CARLISLE STREET LINK RD       0       1       0         CARLISLE STREET       6       0       0		2		
BROOK STREET       5       6       9         BROWNLOW STREET       31       54       51         BRUNSWICK STREET       0       8       9         BUCKINGHAM STREET       75       76       71         BULL LANE (OFF LAWRENCE ST)       4       0       0         BULL LANE (OFF EAST PARADE)       3       0       0         BURTON GREEN       0       2       0         BURTON STONE LANE       3       5       1         BUTCHER TERRACE       5       2       6         CAMBRIDGE STREET       40       14       49         CAMERON GROVE       7       1       5         CAMPLESHON ROAD       4       0       0         CARLY STREET       8       5       12         CARL STREET       1       0       2         CARLETON STREET/CARLISLE STREET LINK RD       0       1       0         CARLISLE STREET       6       0       0		1	0	
BROWNLOW STREET       31       54       51         BRUNSWICK STREET       0       8       9         BUCKINGHAM STREET       75       76       71         BULL LANE (OFF LAWRENCE ST)       4       0       0         BULL LANE (OFF EAST PARADE)       3       0       0         BURTON GREEN       0       2       0         BURTON STONE LANE       3       5       1         BUTCHER TERRACE       5       2       6         CAMBRIDGE STREET       40       14       49         CAMERON GROVE       7       1       5         CAMPLESHON ROAD       4       0       0         CAREY STREET       8       5       12         CARL STREET       1       0       2         CARLETON STREET       50       13       1         CARLETON STREET/CARLISLE STREET LINK RD       0       1       0         CARLISLE STREET       6       0       0	BROMLEY STREET	0	1	2
BRUNSWICK STREET       0       8       9         BUCKINGHAM STREET       75       76       71         BULL LANE (OFF LAWRENCE ST)       4       0       0         BULL LANE (OFF EAST PARADE)       3       0       0         BURTON GREEN       0       2       0         BURTON STONE LANE       3       5       1         BUTCHER TERRACE       5       2       6         CAMBRIDGE STREET       40       14       49         CAMERON GROVE       7       1       5         CAMPLESHON ROAD       4       0       0         CARLESHON ROAD       4       0       0         CARL STREET       8       5       12         CARL STREET       1       0       2         CARLETON STREET/CARLISLE STREET LINK RD       0       1       0         CARLISLE STREET       6       0       0	BROOK STREET	5	6	9
BUCKINGHAM STREET       75       76       71         BULL LANE (OFF LAWRENCE ST)       4       0       0         BULL LANE (OFF EAST PARADE)       3       0       0         BURTON GREEN       0       2       0         BURTON STONE LANE       3       5       1         BUTCHER TERRACE       5       2       6         CAMBRIDGE STREET       40       14       49         CAMERON GROVE       7       1       5         CAMPLESHON ROAD       4       0       0         CAREY STREET       8       5       12         CARL STREET       1       0       2         CARLETON STREET/CARLISLE STREET LINK RD       0       1       0         CARLISLE STREET       6       0       0	BROWNLOW STREET	31	54	51
BULL LANE (OFF LAWRENCE ST)       4       0       0         BULL LANE(OFF EAST PARADE)       3       0       0         BURTON GREEN       0       2       0         BURTON STONE LANE       3       5       1         BUTCHER TERRACE       5       2       6         CAMBRIDGE STREET       40       14       49         CAMERON GROVE       7       1       5         CAMPLESHON ROAD       4       0       0         CAREY STREET       8       5       12         CARL STREET       1       0       2         CARLETON STREET/CARLISLE STREET LINK RD       0       1       0         CARLISLE STREET       6       0       0	BRUNSWICK STREET	0	8	9
BULL LANE (OFF EAST PARADE)       3       0       0         BURTON GREEN       0       2       0         BURTON STONE LANE       3       5       1         BUTCHER TERRACE       5       2       6         CAMBRIDGE STREET       40       14       49         CAMERON GROVE       7       1       5         CAMPLESHON ROAD       4       0       0         CAREY STREET       8       5       12         CARL STREET       1       0       2         CARLETON STREET/CARLISLE STREET LINK RD       0       1       0         CARLISLE STREET       6       0       0	BUCKINGHAM STREET	75	76	71
BURTON GREEN       0       2       0         BURTON STONE LANE       3       5       1         BUTCHER TERRACE       5       2       6         CAMBRIDGE STREET       40       14       49         CAMERON GROVE       7       1       5         CAMPLESHON ROAD       4       0       0         CAREY STREET       8       5       12         CARL STREET       1       0       2         CARLETON STREET       50       13       1         CARLETON STREET/CARLISLE STREET LINK RD       0       1       0         CARLISLE STREET       6       0       0	BULL LANE (OFF LAWRENCE ST)	4	0	0
BURTON STONE LANE       3       5       1         BUTCHER TERRACE       5       2       6         CAMBRIDGE STREET       40       14       49         CAMERON GROVE       7       1       5         CAMPLESHON ROAD       4       0       0         CAREY STREET       8       5       12         CARL STREET       1       0       2         CARLETON STREET       50       13       1         CARLETON STREET/CARLISLE STREET LINK RD       0       1       0         CARLISLE STREET       6       0       0	BULL LANE(OFF EAST PARADE)	3	0	0
BUTCHER TERRACE       5       2       6         CAMBRIDGE STREET       40       14       49         CAMERON GROVE       7       1       5         CAMPLESHON ROAD       4       0       0         CAREY STREET       8       5       12         CARL STREET       1       0       2         CARLETON STREET       50       13       1         CARLETON STREET/CARLISLE STREET LINK RD       0       1       0         CARLISLE STREET       6       0       0	BURTON GREEN	0	2	0
CAMBRIDGE STREET       40       14       49         CAMERON GROVE       7       1       5         CAMPLESHON ROAD       4       0       0         CAREY STREET       8       5       12         CARL STREET       1       0       2         CARLETON STREET       50       13       1         CARLETON STREET/CARLISLE STREET LINK RD       0       1       0         CARLISLE STREET       6       0       0	BURTON STONE LANE	3	5	1
CAMERON GROVE       7       1       5         CAMPLESHON ROAD       4       0       0         CAREY STREET       8       5       12         CARL STREET       1       0       2         CARLETON STREET       50       13       1         CARLETON STREET/CARLISLE STREET LINK RD       0       1       0         CARLISLE STREET       6       0       0	BUTCHER TERRACE	5	2	6
CAMPLESHON ROAD       4       0       0         CAREY STREET       8       5       12         CARL STREET       1       0       2         CARLETON STREET       50       13       1         CARLETON STREET/CARLISLE STREET LINK RD       0       1       0         CARLISLE STREET       6       0       0	CAMBRIDGE STREET	40	14	49
CAREY STREET       8       5       12         CARL STREET       1       0       2         CARLETON STREET       50       13       1         CARLETON STREET/CARLISLE STREET LINK RD       0       1       0         CARLISLE STREET       6       0       0	CAMERON GROVE	7	1	5
CARL STREET         1         0         2           CARLETON STREET         50         13         1           CARLETON STREET/CARLISLE STREET LINK RD         0         1         0           CARLISLE STREET         6         0         0	CAMPLESHON ROAD	4	0	0
CARLETON STREET         50         13         1           CARLETON STREET/CARLISLE STREET LINK RD         0         1         0           CARLISLE STREET         6         0         0	CAREY STREET	8	5	12
CARLETON STREET         50         13         1           CARLETON STREET/CARLISLE STREET LINK RD         0         1         0           CARLISLE STREET         6         0         0	CARL STREET	1	0	2
CARLISLE STREET 6 0 0		50	13	
CARLISLE STREET 6 0 0	CARLETON STREET/CARLISLE STREET LINK RD	0	1	0
		6	0	-
			90	

CARNOT STREET         0         5         5           CARRILANE         29         19         23           CARRINGTON AVENUE         0         0         2           CASTLEGATE         182         151         188           CECILIA PLACE         10         8         4           CEMETERY ROAD         42         15         12           CENTURION WAY         2         0         1           CHALONERS ROAD         0         2         8           CHAPEL ROW         5         6         25           CHAILTON STREET         17         14         10           CHATSWORTH TERRACE         3         5         5           CHAUCER STREET         8         4         1           CHERRY HILL LANE         0         0         1           CHERRY HANE         7         0         0		2005 - 06	2006 - 07	2007 - 08
CARR LANE  CARRINGTON AVENUE  CASTLEGATE  (10)  CASTLEGATE  (11)  110  RA  42  CEOLLAPLACE  CEMETERY ROAD  CEMETERY ROAD  CENTURION WAY  (11)  CHALONERS ROAD  CHALONERS ROAD  CHALONERS ROAD  CHAPEL ROW  5 6 25  CHARLITON STREET  CHARSWORTH TERRACE  3 5 5  CHARLITON STREET  CHERRY HILL LANE  CHERRY HILL LANE  CHERRY HILL LANE  CHERRY LANE  CHERRY LANE  CHERRY LANE  CHERRY LANE  CHERRY STREET  CHURCH LANE  CHURCH STREET  CHURCH LANE  CHURCH STREET  CLARENCE STREET  CLEMENTSTREET  CLEMEN				
CARRINGTON AVENUE         0         0         2           CASTLEGATE         182         151         188           CECILIA PLACE         10         8         4           CEMETERY ROAD         42         15         12           CEMTURION WAY         2         0         1           CHALONERS ROAD         0         2         8           CHAPLE ROW         5         6         25           CHARLTON STREET         17         14         10           CHARTSWORTH TERRACE         3         5         5           CHARLTON STREET         8         4         1           CHERRY STREET         8         4         1           CHERRY LANE         7         0         0           CHERRY STREET         13         1         9           CHERRY STREET         13         1         9           CHERRY VANE         7         0         0         0           CHERRY STREET         13         1         9           CHERRY STREET         13         1         9           CHERRY STREET         16         38         23           CINDRE LANE         0         0 <td></td> <td>-</td> <td>-</td> <td></td>		-	-	
CASTLEGATE         182         151         188           CECILIA PLACE         10         8         4           CEMETERY ROAD         42         15         12           CENTURION WAY         2         0         1           CHALONERS ROAD         0         2         8           CHAPEL ROW         5         6         25           CHARLTON STREET         17         14         10           CHASWORTH TERRACE         3         5         5           CHAILTON STREET         17         14         10           CHASWORTH TERRACE         3         5         5           CHAUCER STREET         8         4         1           CHERRY HILL LANE         0         0         1           CHERRY STREET         13         1         9           CHESTNUT AVENUE         0         0         1           CHERRY STREET         13         1         9           CHESTNUT AVENUE         0         0         1           CHURCH LANE         4         17         4           CHURCH LANE         4         17         4           CHURCH LANE         0         0 <t< td=""><td></td><td></td><td></td><td></td></t<>				
CECILIA PLACE         10         8         4           CEMETERY ROAD         42         15         12           CENTURION WAY         2         0         1           CHALONERS ROAD         0         2         8           CHAPLE ROW         5         6         25           CHARLTON STREET         17         14         10           CHARLTON STREET         8         4         1           CHERRY STREET         8         4         1           CHERRY LANE         7         0         0           CHERRY LANE         7         0         0           CHERRY STREET         13         1         9           CHERRY LANE         7         0         0           CHERRY TAVENUE         0         0         0         1           CHERRY TREET         16         38         23         2           CLAREMONT TERRACE         51         47         41			-	
CEMETERY ROAD         42         15         12           CENTURION WAY         2         0         1           CHALONERS ROAD         0         2         8           CHAPEL ROW         5         6         25           CHARLON STREET         17         14         10           CHATSWORTH TERRACE         3         5         5           CHARVERS STREET         8         4         1           CHERRY HILL LANE         0         0         1           CHERRY LANE         7         0         0           CHERRY STREET         13         1         9           CHERSTNUT AVENUE         0         0         1           CHURCH LANE         4         17         4           CHURCH LANE         4         17         4           CHURCH LANE         9         0         1           CHURCH LANE         0         0         1           CHURCH LANE         4         17         4           CHURCH LANE         4         17         4           CHURCH STREET         16         38         23           CINDER LANE         0         0         1				
CENTURION WAY         2         0         1           CHALONERS ROAD         0         2         8           CHAPEL ROW         5         6         25           CHARLTON STREET         17         14         10           CHATSWORTH TERRACE         3         5         5           CHAUCER STREET         8         4         1           CHERRY STREET         8         4         1           CHERRY LANE         7         0         0           CHERRY STREET         13         1         9           CHERRY STREET         13         1         9           CHERRY STREET         13         1         9           CHESTNUT AVENUE         0         0         1           CHERRY STREET         16         38         23           CHURCH LANE         4         17         4           CHURCH LANE         0         0         1           CHURCH LANE         0         0         1           CHURCH LANE         0         0         1           CLARENDON STREET         16         38         23           CINDER LANE         7         3         2 <td></td> <td></td> <td></td> <td>-</td>				-
CHALONERS ROAD         0         2         8           CHAPEL ROW         5         6         25           CHARLTON STREET         17         14         10           CHAUSWORTH TERRACE         3         5         5           CHAUGER STREET         8         4         1           CHERRY HILL LANE         0         0         1           CHERRY HILL LANE         7         0         0           CHERRY HILL LANE         7         0         0           CHERRY HILL LANE         7         0         0           CHERRY STREET         13         1         9           CHESTNUT AVENUE         0         0         1           CHESTNUT AVENUE         0         0         1           CHURCH LANE         4         17         4           CHURCH STREET         16         38         23           CINDER LANE         0         0         1           CLAREMONT TERRACE         51         4         41         4           CLAREMONT TERRACE         51         4         41         1         0         1         1         0         1         1         1         0				
CHAPEL ROW         5         6         25           CHARITON STREET         17         14         10           CHATSWORTH TERRACE         3         5         5           CHAUCER STREET         8         4         1           CHERRY STREET         0         0         1           CHERRY LANE         7         0         0           CHERRY STREET         13         1         9           CHESTNUT AVENUE         0         0         1           CHURCH LANE         4         17         4           CHURCH STREET         16         38         23           CINDER LANE         0         0         1           CLAREMONT TERRACE         51         47         41           CLAREMONT TERRACE         51         47         41           CLARENDONS COURT         1         0         1           CLEMENT STREET         6         7         5           CLEMENT HORPE         11         20         20           CLEVELAND STREET         0         1         1           CLIFTON DALE         0         1         1           CLIFTON GREEN         15         1				
CHARLTON STREET         17         14         10           CHATSWORTH TERRACE         3         5         5           CHAUCER STREET         8         4         1           CHERRY HILL LANE         0         0         1           CHERRY LANE         7         0         0           CHERRY STREET         13         1         9           CHERTNUT AVENUE         0         0         1           CHESTNUT AVENUE         0         0         1           CHESTRUT AVENUE         0         0         1           CHESTREET         16         38         23           CHURCH LANE         4         17         4           CHURCH LANE         0         0         1           CHURCH LANE         0         0         1           CHURCH STREET         16         38         23           CLARENDON SCOURT         1         1         0         1           CLEMENT STREET         6         7<				
CHATSWORTH TERRACE         3         5         5           CHAUCER STREET         8         4         1           CHERRY HILL LANE         0         0         1           CHERRY HANE         7         0         0           CHERRY STREET         13         1         9           CHESTNUT AVENUE         0         0         1           CHURCH LANE         4         17         4           CHURCH LANE         4         17         4           CHURCH LANE         4         17         4           CHURCH STREET         16         38         23           CINDER LANE         0         0         1           CLAREMONT TERRACE         51         47         41           CLAREMONT TERRACE         51         47         41           CLARENDONS COURT         1         0         1           CLEMENTHORPE         11         20         20           CLEVELAND STREET         6         7         5           CLEMENTHORPE         11         20         20           CLEVELAND STREET         25         13         18           CLIFTON DALE         0         1				
CHAUCER STREET         8         4         1           CHERRY HILL LANE         0         0         1           CHERRY STREET         13         1         9           CHESTNUT AVENUE         0         0         1           CHURCH LANE         4         17         4           CHURCH STREET         16         38         23           CINDER LANE         0         0         1           CLAREMONT TERRACE         51         47         41           CLARENCE STREET         7         3         2           CLARENDONS COURT         1         0         1           CLEMENT STREET         6         7         5           CLEMENTHORPE         11         20         20           CLEVELAND STREET         0         1         1           CLIFTON STREET         25         13         18           CLIFTON DALE         0         1         1           CLIFTON GREEN         15         1         7           CLIFTON GREEN         15         1         7           CLIFTON GREEN         15         1         7           CLIFTON GREEN         15         1				
CHERRY HILL LANE         0         0         1           CHERRY LANE         7         0         0           CHERRY STREET         13         1         9           CHESTNUT AVENUE         0         0         1           CHURCH LANE         4         17         4           CHURCH STREET         16         38         23           CINDER LANE         0         0         1           CLAREMONT TERRACE         51         47         41           CLAREMONT TERRACE         51         47         41           CLARENDONS COURT         1         0         1         1           CLEMENT STREET         6         7         5         2         2           CLEMENTHORPE         11         20         20         2         2         1         1         0         1         1         1         1         1         1         1         1         1         1         1         1         2         2         0         1         1         1         2         0         1         1         1         1         1         1         1         1         1         1         1				
CHERRY LANE         7         0         0           CHERRY STREET         13         1         9           CHESTNUT AVENUE         0         0         1           CHURCH LANE         4         17         4           CHURCH STREET         16         38         23           CINDER LANE         0         0         1           CLAREMONT TERRACE         51         47         41           CLARENCE STREET         7         3         2           CLARENDONS COURT         1         0         1           CLEMENTHORPE         11         20         2           CLEVELAND STREET         6         7         5           CLEVELAND STREET         0         1         1           CLIFTON STREET         25         13         18           CLIFTON DALE         0         1         1           CLIFTON GREEN         15         1         7           CLISTON GREEN         15         1         7           CLISTON GREEN         15         1         7           CLISTON GREEN         15         1         7           CLISTREET         4         3         7 <td></td> <td></td> <td></td> <td></td>				
CHERRY STREET         13         1         9           CHESTNUT AVENUE         0         0         1           CHURCH LANE         4         17         4           CHURCH STREET         16         38         23           CINDER LANE         0         0         1           CLAREMONT TERRACE         51         47         41           CLARENCE STREET         7         3         2           CLARENDONS COURT         1         0         1           CLEMENT STREET         6         7         5           CLEMENTHORPE         11         20         20           CLEVELAND STREET         0         1         1         1         1           CLIFTOR STREET         25         13         18         11         1		_	_	
CHESTNUT AVENUE         0         0         1           CHURCH LANE         4         17         4           CHURCH STREET         16         38         23           CINDER LANE         0         0         1           CLAREMONT TERRACE         51         47         41           CLARENCO STREET         7         3         2           CLARENDONS COURT         1         0         1           CLEMENT STREET         6         7         5           CLEMENTHORPE         11         20         20           CLEVELAND STREET         0         1         1         1         1         1         1         1         1         1         1         1         1         1         1         20         20         CLEVELAND STREET         0         1         1         1         1         20         20         CLEVELAND STREET         0         1         1         1         1         20         20         1         1         1         2         2         1         3         1         7         1         1         3         6         1         7         1         4         8         1 <td></td> <td></td> <td></td> <td></td>				
CHURCH LANE       4       17       4         CHURCH STREET       16       38       23         CINDER LANE       0       0       1         CLAREMONT TERRACE       51       47       41         CLARENOE STREET       7       3       2         CLARENDONS COURT       1       0       1         CLEMENT STREET       6       7       5         CLEMENTHORPE       11       20       20         CLEVELAND STREET       0       1       1         CLIFTON STREET       25       13       18         CLIFTON DALE       0       0       1         CLIFTON GREEN       15       1       7         CLIFTON GREEN       15       2       8       11 <t< td=""><td></td><td></td><td></td><td></td></t<>				
CHURCH STREET         16         38         23           CINDER LANE         0         0         1           CLAREMONT TERRACE         51         47         41           CLARENCE STREET         7         3         2           CLARENDONS COURT         1         0         1           CLEMENT STREET         6         7         5           CLEMENTHORPE         11         20         20           CLEVELAND STREET         0         1         1         1           CLIFTOR STREET         25         13         18         18         11         20         20           CLIFTON DALE         0         1         1         7         17         7         67         17         17         17         17         17         18         18         11         7         14         8         11         17         17         17         18         18         11         17         17         17         14         8         14         14         18         14         18         14         18         14         18         14         18         14         18         14         18         14				
CINDER LANE       0       0       1         CLAREMONT TERRACE       51       47       41         CLARENCE STREET       7       3       2         CLARENDONS COURT       1       0       1         CLEMENT STREET       6       7       5         CLEMENTHORPE       11       20       20         CLEVELAND STREET       0       1       1         CLIFFORD STREET       25       13       18         CLIFTON OALE       0       0       1         CLIFTON GREEN       15       1       7         CLISTON GREEN       15       1       7         CLOISTER WALK       7       14       8         COLE STREET       4       3       7         COLLIERSO STREET       4       8       14         COLLIERGATE       34       58       39         COLLIERGATE       34       58       39         COLLIERGATE       34       58       39         COMPTON STREET       2       8       11         COPPERGATE       3       6       13         COPPERGATE       3       6       13         COPPERGAT				
CLAREMONT TERRACE         51         47         41           CLARENCE STREET         7         3         2           CLARENDONS COURT         1         0         1           CLEMENT STREET         6         7         5           CLEMENTHORPE         11         20         20           CLEVELAND STREET         0         1         1           CLIFFON STREET         25         13         18           CLIFTON         73         67         17           CLIFTON GREEN         0         0         1           CLIFTON GREEN         15         1         7           CLISTER WALK         7         14         8           COLE STREET         4         3         7           COLLESS STREET         4         8         14           COLLIEGE STREET         62         51         29           COLLIEGE STREET         62         51         29           COLLIERGATE         34         58         39           COMPTON STREET         2         8         11           COPPERGATE         3         6         13           COPPERGATE         3         6				
CLARENCE STREET       7       3       2         CLARENDONS COURT       1       0       1         CLEMENT STREET       6       7       5         CLEMENTHORPE       11       20       20         CLEVELAND STREET       0       1       1         CLIFFORD STREET       25       13       18         CLIFTON STREET       25       13       18         CLIFTON GREEN       7       3       67       17         CLIFTON GREEN       15       1       7       7         CLOISTER WALK       7       14       8       4       8       14       8       14       8       14       8       14       COLENSO STREET       4       8       14       4       8       14       4       8       14       4       8       14       4       8       14       4       8       14       4       8       14       4       8       14       4       8       14       8       14       5       13       18       18       14       18       14       18       18       18       18       18       18       18       17       2       18			-	•
CLARENDONS COURT       1       0       1         CLEMENT STREET       6       7       5         CLEWENTHORPE       11       20       20         CLEVELAND STREET       0       1       1         CLIFFORD STREET       25       13       18         CLIFTON       73       67       17         CLIFTON DALE       0       0       1         CLIFTON GREEN       15       1       7         CLISTER WALK       7       14       8         COLE STREET       4       3       7         COLENSO STREET       4       8       14         COLLIEGE STREET       62       51       29         COLLIERGATE       34       58       39         COMPTON STREET       2       8       11         CONEY STREET       126       81       72         COPPERGATE       3       6       13         CONPTON STREET       2       8       11         CONPTON STREET       2       8       11         CONPERGATE       3       6       13         CONPTON STREET       0       8       2         COUNTON DE B				
CLEMENT STREET       6       7       5         CLEMENTHORPE       11       20       20         CLEVELAND STREET       0       1       1         CLIFFORD STREET       25       13       18         CLIFTON       73       67       17         CLIFTON DALE       0       0       1         CLIFTON GREEN       15       1       7         CLISTER WALK       7       14       8         COLE STREET       4       3       7         COLENSO STREET       4       8       14         COLLEGE STREET       62       51       29         COLLIERGATE       34       58       39         COMPTON STREET       2       8       11         CONEY STREET       126       81       72         COPPERGATE       3       6       13         COPPERGATE       3       6       13         COPPERGATE       0       8       2         COUNT DE BURGH TERRACE       0       3       1         COUNTY STAND ROAD       5       0       0         CROMER STREET       0       0       13         CROMWELL R				-
CLEMENTHORPE       11       20       20         CLEVELAND STREET       0       1       1         CLIFFORD STREET       25       13       18         CLIFTON       73       67       17         CLIFTON DALE       0       0       1         CLIFTON GREEN       15       1       7         CLOISTER WALK       7       14       8         COLE STREET       4       3       7         COLESNO STREET       4       8       14         COLLIEGE STREET       62       51       29         COLLIERGATE       34       58       39         COMPTON STREET       2       8       11         CONEY STREET       126       81       72         COPPERGATE       3       6       13         CORNLANDS RD       0       8       2         COUNTY DE BURGH TERRACE       0       3       1         COUNTY STAND ROAD       5       0       0         CROSS STREET       7       9       5         CUMBERLAND ST       120       96       108         CURZON TERRACE       13       1       6 <td< td=""><td></td><td>-</td><td></td><td></td></td<>		-		
CLEVELAND STREET       0       1       1         CLIFFORD STREET       25       13       18         CLIFTON       73       67       17         CLIFTON DALE       0       0       1         CLIFTON GREEN       15       1       7         CLOISTER WALK       7       14       8         COLE STREET       4       3       7         COLESO STREET       4       8       14         COLLIEGE STREET       62       51       29         COLLIERGATE       34       58       39         COMPTON STREET       2       8       11         CONEY STREET       126       81       72         COPPERGATE       3       6       13         CONNLANDS RD       0       8       2         COUNT DE BURGH TERRACE       0       3       1         COUNTY STAND ROAD       5       0       0         CROMER STREET       0       0       13         CROMWELL ROAD       53       70       76         CROSS STREET       7       9       5         CUBZANO TERRACE       13       1       6         CUS				
CLIFFORD STREET       25       13       18         CLIFTON       73       67       17         CLIFTON DALE       0       0       1         CLIFTON GREEN       15       1       7         CLOISTER WALK       7       14       8         COLE STREET       4       3       7         COLESSO STREET       4       8       14         COLLEGE STREET       62       51       29         COLLIERGATE       34       58       39         COMPTON STREET       2       8       11         CONEY STREET       126       81       72         COPPERGATE       3       6       13         COPPERGATE       3       6       13         COUNT DE BURGH TERRACE       0       3       1         COUNT DE BURGH TERRACE       0       0       13         CROMEL ROAD       5       0       0         CROSS STREET       7       9       5         CUMBERLAND ST       120       96       108         CURZON TERRACE       13       1       6         CUSTANCE WALK       2       13       4         CY				
CLIFTON       73       67       17         CLIFTON DALE       0       0       1         CLIFTON GREEN       15       1       7         CLOISTER WALK       7       14       8         COLE STREET       4       3       7         COLENSO STREET       4       8       14         COLLEGE STREET       62       51       29         COLLIERGATE       34       58       39         COMPTON STREET       2       8       11         CONEY STREET       126       81       72         COPPERGATE       3       6       13         COPPERGATE       3       6       13         CONNLANDS RD       0       8       2         COUNT DE BURGH TERRACE       0       3       1         COUNTY STAND ROAD       5       0       0         CROMER STREET       0       0       13         CROMWELL ROAD       53       70       76         CROSS STREET       7       9       5         CUMBERLAND ST       120       96       108         CURZON TERRACE       13       1       6         CUSTANCE				
CLIFTON DALE       0       0       1         CLIFTON GREEN       15       1       7         CLOISTER WALK       7       14       8         COLE STREET       4       3       7         COLENSO STREET       4       8       14         COLLEGE STREET       62       51       29         COLLIERGATE       34       58       39         COMPTON STREET       2       8       11         CONEY STREET       126       81       72         COPPERGATE       3       6       13         COUNT DE BURGH TERRACE       0       3       1         COUNT DE BURGH TERRACE       0       0       13         CROMBER STREET       0       0       13         CROWS STREET				
CLIFTON GREEN       15       1       7         CLOISTER WALK       7       14       8         COLE STREET       4       3       7         COLENSO STREET       4       8       14         COLLEGE STREET       62       51       29         COLLIERGATE       34       58       39         COMPTON STREET       2       8       11         CONEY STREET       126       81       72         COPPERGATE       3       6       13         COPPERGATE       3       6       13         CONLANDS RD       0       8       2         COUNT DE BURGH TERRACE       0       3       1         COUNTY STAND ROAD       5       0       0         CROMER STREET       0       0       13         CROWWELL ROAD       53       70       76         CROSS STREET       7       9       5         CUMBERLAND ST       120       96       108         CUSTANCE WALK       2       13       4         CYCLE STREET       4       2       0         CYGNET STREET       8       8       3         DALE STR				
CLOISTER WALK       7       14       8         COLE STREET       4       3       7         COLENSO STREET       4       8       14         COLLEGE STREET       62       51       29         COLLIERGATE       34       58       39         COMPTON STREET       2       8       11         CONEY STREET       126       81       72         COPPERGATE       3       6       13         COPPERGATE       3       6       13         CONLANDS RD       0       8       2         COUNT DE BURGH TERRACE       0       3       1         COUNTY STAND ROAD       5       0       0         CROMER STREET       0       0       13         CROMWELL ROAD       53       70       76         CROSS STREET       7       9       5         CUMBERLAND ST       120       96       108         CURZON TERRACE       13       1       6         CUSTANCE WALK       2       13       4         CYCLE STREET       4       2       0         CYGNET STREET       8       8       3         DALE SL				
COLE STREET       4       3       7         COLENSO STREET       4       8       14         COLLIEGE STREET       62       51       29         COLLIERGATE       34       58       39         COMPTON STREET       2       8       11         CONEY STREET       126       81       72         COPPERGATE       3       6       13         COPPERGATE       3       6       13         COPPERGATE       0       8       2         COPPERGATE       3       6       13         CONTAINDS RD       0       8       2         COUNT DE BURGH TERRACE       0       3       1         COUNTY STAND ROAD       5       0       0         CROMER STREET       0       0       13         CROMWELL ROAD       53       70       76         CROSS STREET       7       9       5         CUMBERLAND ST       120       96       108         CUSTANCE WALK       2       13       4         CYCLE STREET       4       2       0         CYGNET STREET       8       8       3         DALE STREET </td <td></td> <td></td> <td>-</td> <td></td>			-	
COLENSO STREET       4       8       14         COLLEGE STREET       62       51       29         COLLIERGATE       34       58       39         COMPTON STREET       2       8       11         CONEY STREET       126       81       72         COPPERGATE       3       6       13         COPPERGATE       3       6       13         COPPERGATE       0       8       2         COUNTANDS RD       0       8       2         COUNT DE BURGH TERRACE       0       3       1         COUNTY STAND ROAD       5       0       0         CROMER STREET       0       0       13         CROMWELL ROAD       53       70       76         CROSS STREET       7       9       5         CUMBERLAND ST       120       96       108         CUSZON TERRACE       13       1       6         CUSTANCE WALK       2       13       4         CYCLE STREET       4       2       0         CYGNET STREET       8       8       3         DALE STREET       36       25       31         DALES L				
COLLEGE STREET       62       51       29         COLLIERGATE       34       58       39         COMPTON STREET       2       8       11         CONEY STREET       126       81       72         COPPERGATE       3       6       13         COPPERGATE       3       6       13         CORNLANDS RD       0       8       2         COUNT DE BURGH TERRACE       0       3       1         COUNTY STAND ROAD       5       0       0         CROMER STREET       0       0       13         CROMWELL ROAD       53       70       76         CROSS STREET       7       9       5         CUMBERLAND ST       120       96       108         CURZON TERRACE       13       1       6         CUSTANCE WALK       2       13       4         CYCLE STREET       4       2       0         CYGNET STREET       8       8       3         DALE STREET       36       25       31         DALES LANE       1       5       10				
COLLIERGATE       34       58       39         COMPTON STREET       2       8       11         CONEY STREET       126       81       72         COPPERGATE       3       6       13         CORNLANDS RD       0       8       2         COUNT DE BURGH TERRACE       0       3       1         COUNTY STAND ROAD       5       0       0         CROMER STREET       0       0       13         CROMWELL ROAD       53       70       76         CROSS STREET       7       9       5         CUMBERLAND ST       120       96       108         CURZON TERRACE       13       1       6         CUSTANCE WALK       2       13       4         CYCLE STREET       4       2       0         CYGNET STREET       8       8       3         DALE STREET       36       25       31         DALES LANE       1       5       10		-	_	
COMPTON STREET       2       8       11         CONEY STREET       126       81       72         COPPERGATE       3       6       13         CORNLANDS RD       0       8       2         COUNT DE BURGH TERRACE       0       3       1         COUNTY STAND ROAD       5       0       0         CROMER STREET       0       0       13         CROMWELL ROAD       53       70       76         CROSS STREET       7       9       5         CUMBERLAND ST       120       96       108         CURZON TERRACE       13       1       6         CUSTANCE WALK       2       13       4         CYCLE STREET       4       2       0         CYGNET STREET       8       8       3         DALE STREET       36       25       31         DALES LANE       1       5       10				
CONEY STREET       126       81       72         COPPERGATE       3       6       13         CORNLANDS RD       0       8       2         COUNT DE BURGH TERRACE       0       3       1         COUNTY STAND ROAD       5       0       0         CROMER STREET       0       0       13         CROMWELL ROAD       53       70       76         CROSS STREET       7       9       5         CUMBERLAND ST       120       96       108         CURZON TERRACE       13       1       6         CUSTANCE WALK       2       13       4         CYCLE STREET       4       2       0         CYGNET STREET       8       8       3         DALE STREET       36       25       31         DALES LANE       1       5       10				39
COPPERGATE       3       6       13         CORNLANDS RD       0       8       2         COUNT DE BURGH TERRACE       0       3       1         COUNTY STAND ROAD       5       0       0         CROMER STREET       0       0       13         CROMWELL ROAD       53       70       76         CROSS STREET       7       9       5         CUMBERLAND ST       120       96       108         CURZON TERRACE       13       1       6         CUSTANCE WALK       2       13       4         CYCLE STREET       4       2       0         CYGNET STREET       8       8       3         DALE STREET       36       25       31         DALES LANE       1       5       10				
CORNLANDS RD         0         8         2           COUNT DE BURGH TERRACE         0         3         1           COUNTY STAND ROAD         5         0         0           CROMER STREET         0         0         13           CROMWELL ROAD         53         70         76           CROSS STREET         7         9         5           CUMBERLAND ST         120         96         108           CURZON TERRACE         13         1         6           CUSTANCE WALK         2         13         4           CYCLE STREET         4         2         0           CYGNET STREET         8         8         3           DALE STREET         36         25         31           DALES LANE         1         5         10			81	72
COUNT DE BURGH TERRACE       0       3       1         COUNTY STAND ROAD       5       0       0         CROMER STREET       0       0       13         CROMWELL ROAD       53       70       76         CROSS STREET       7       9       5         CUMBERLAND ST       120       96       108         CURZON TERRACE       13       1       6         CUSTANCE WALK       2       13       4         CYCLE STREET       4       2       0         CYGNET STREET       8       8       3         DALE STREET       36       25       31         DALES LANE       1       5       10				
COUNTY STAND ROAD       5       0       0         CROMER STREET       0       0       13         CROMWELL ROAD       53       70       76         CROSS STREET       7       9       5         CUMBERLAND ST       120       96       108         CURZON TERRACE       13       1       6         CUSTANCE WALK       2       13       4         CYCLE STREET       4       2       0         CYGNET STREET       8       8       3         DALE STREET       36       25       31         DALES LANE       1       5       10				
CROMER STREET       0       0       13         CROMWELL ROAD       53       70       76         CROSS STREET       7       9       5         CUMBERLAND ST       120       96       108         CURZON TERRACE       13       1       6         CUSTANCE WALK       2       13       4         CYCLE STREET       4       2       0         CYGNET STREET       8       8       3         DALE STREET       36       25       31         DALES LANE       1       5       10	COUNT DE BURGH TERRACE		3	1
CROMWELL ROAD       53       70       76         CROSS STREET       7       9       5         CUMBERLAND ST       120       96       108         CURZON TERRACE       13       1       6         CUSTANCE WALK       2       13       4         CYCLE STREET       4       2       0         CYGNET STREET       8       8       3         DALE STREET       36       25       31         DALES LANE       1       5       10	COUNTY STAND ROAD	5	0	0
CROSS STREET       7       9       5         CUMBERLAND ST       120       96       108         CURZON TERRACE       13       1       6         CUSTANCE WALK       2       13       4         CYCLE STREET       4       2       0         CYGNET STREET       8       8       3         DALE STREET       36       25       31         DALES LANE       1       5       10	CROMER STREET	0	0	13
CUMBERLAND ST       120       96       108         CURZON TERRACE       13       1       6         CUSTANCE WALK       2       13       4         CYCLE STREET       4       2       0         CYGNET STREET       8       8       3         DALE STREET       36       25       31         DALES LANE       1       5       10	CROMWELL ROAD	53	70	76
CURZON TERRACE       13       1       6         CUSTANCE WALK       2       13       4         CYCLE STREET       4       2       0         CYGNET STREET       8       8       3         DALE STREET       36       25       31         DALES LANE       1       5       10	CROSS STREET	7	9	5
CUSTANCE WALK       2       13       4         CYCLE STREET       4       2       0         CYGNET STREET       8       8       3         DALE STREET       36       25       31         DALES LANE       1       5       10	CUMBERLAND ST	120	96	108
CYCLE STREET       4       2       0         CYGNET STREET       8       8       3         DALE STREET       36       25       31         DALES LANE       1       5       10	CURZON TERRACE	13	1	6
CYGNET STREET         8         8         3           DALE STREET         36         25         31           DALES LANE         1         5         10	CUSTANCE WALK	2	13	4
DALE STREET         36         25         31           DALES LANE         1         5         10	CYCLE STREET	4	2	0
DALES LANE 1 5 10	CYGNET STREET	8	8	3
	DALE STREET	36	25	31
DALCHIEF CROVE	DALES LANE	1	5	10
DALGUISE GROVE   3   3   0	DALGUISE GROVE	3	3	0

	2005 - 06	2006 - 07	2007 - 08
DALTON TERRACE	8	5	10
DANESFORT AVENUE	5	0	0
DARNBOROUGH STREET	16	5	14
DAVYGATE	827	280	167
DAYSFOOT COURT	6	200	5
	19	15	0
DE GREY STREET			_
DE GREY TERRACE	24	9	0
DEANGATE DEL DAGE	137	109	136
DEL PYKE	23	21	16
DELWOOD-FULFORD	1	0	0
DENNIS STREET	60	49	34
DENNIS STREET/ST DENYS ROAD LINK ROAD	0	1	2
DENNISON STREET	6	15	16
DENNISON STREET/GLADSTONE STREET LINK ROAD	0	1	0
DEWSBURY TERRACE	20	26	24
DIAMOND STREET	32	19	29
DIXONS YARD	37	50	58
DODGSON TERRACE	3	4	0
DODSWORTH AVENUE	4	0	0
DOVE STREET	5	14	16
DRAKE STREET	5	8	9
DRIFFIELD TERRACE	42	40	38
DUDLEY STREET	7	16	16
DUNCOMBE PLACE	368	281	299
DUNDAS STREET	45	77	37
EARLE STREET	9	5	25
EASON VIEW	0	1	6
EAST MOUNT ROAD	38	50	103
EAST PARADE	48	18	14
EASTWARD AVENUE-FULFORD	0	1	0
EBOR STREET	30	19	20
ELDON STREET	69	105	63
ELDON TERRACE	27	22	40
ELIOT COURT-FULFORD	1	0	0
ELVINGTON TERRACE	17	3	1
EMERALD STREET	13	16	19
EMMERSON STREET	11	5	7
ENFIELD CRESCENT	8	7	8
ESCRICK STREET	1	4	6
	7	6	3
EXHIBITION SQUARE FABER STREET			
	14	28	15
FAIRFAX STREET	42	40	42
FALCONER STREET	19	4	8
FALKLAND STREET	1	6	3
FALSGRAVE CRESCENT	0	4	0
FARNDALE STREET	4	1 -	3
FARRAR STREET	11	5	1
FAWCETT STREET	36	12	16
FEASEGATE	11	13	8
FENWICK STREET	2	8	12
FERN STREET	2	3	9

FETTER LANE FEVERSHAM CRESCENT FEWSTER WAY 9 2 2 4 FIELD LANE FIELD LANE 11 0 0 FIELD LANE FIELD LANE FIELD LANE FIELD LANE FIELD LANE-HESLINGTON 1 1 0 12 FIFTH AVENUE 3 2 0 FILEY TERRACE 1 1 5 10 FINKLE STREET 2 1 0 9 0 FILEY TERRACE FIRST AVENUE 1 0 3 2 2 FINSBURY STREET 1 0 9 0 FIRST AVENUE 1 0 3 2 2 FIRST AVENUE 1 0 0 3 2 2 FIRST AVENUE 1 0 0 0 1 2 FISSHERGATE 1 120 53 59 FITZROY TERRACE 1 1 0 0 0 FILEMING AVE 0 0 0 1 1 FOREST COURT-STRENSALL 0 0 0 2 FOSS BANK 1 0 0 2 FOSS BANK 1 1 0 2 FOSS ISLANDS ROAD 1 77 72 28 FOSSWAY 6 1 0 0 FOUNTAYNE STREET 93 64 37 FOUNTAYNE STREET 93 64 37 FOUNTAYNE STREET 94 6 4 6 FREDERIC STREET 97 115 98 FULFORD CROSS 0 1 1 0 FULFORD ROAD 26 7 13 GARDEN STREET 97 115 98 FULFORD CROSS 0 1 0 0 FULFORD ROAD 26 7 13 GARDEN STREET 97 115 98 FULFORD CROSS 0 1 0 0 FULFORD ROAD 26 7 13 GARDEN STREET 97 115 98 FULFORD CROSS 0 1 0 0 FULFORD ROAD 26 7 13 GARDEN STREET 97 115 98 FULFORD CROSS 0 1 0 0 FULFORD ROAD 26 7 13 GARDEN STREET 97 115 98 FULFORD CROSS 0 1 0 0 FULFORD ROAD 26 7 13 GARDEN STREET 97 115 98 FULFORD CROSS 0 1 0 0 FULFORD ROAD 26 7 13 GARDEN STREET 97 115 98 FULFORD CROSS 0 1 0 0 FULFORD ROAD 26 7 13 GARDEN STREET 97 115 98 FULFORD CROSS 0 1 0 0 FULFORD ROAD 26 7 13 GARDEN STREET 97 115 98 FULFORD CROSS 0 1 0 0 FULFORD ROAD 26 7 13 GARDEN STREET 97 115 98 FULFORD CROSS 0 1 0 0 FULFORD ROAD 26 7 13 GARDEN STREET 97 115 98 FULFORD CROSS 0 1 1 0 FULFORD ROAD 26 7 13 GARDEN STREET 97 115 98 FULFORD CROSS 0 1 1 0 FULFORD ROAD 26 7 13 GARDEN STREET 97 115 98 FULFORD CROSS 0 1 1 0 FULFORD ROAD 26 7 13 GARDEN STREET 97 115 98 FULFORD CROSS 0 1 1 0 FULFORD ROAD 26 7 13 GARDEN STREET 97 115 98 FULFORD CROSS 0 1 1 0 FULFORD ROAD 1 0 0 0 0 0 0 0 0 0 0 0 0 0 0 0 0 0 0 0		2005 - 06	2006 - 07	2007 - 08
FEVERSHAM CRESCENT FEWSTER WAY FIELD LANE FIELD LANE-HESLINGTON FIELD LANE FIELD LANE-HESLINGTON FIELD LANE-HE	FETTER I ANE			
FEWSTER WAY FIELD LANE				
FIELD LANE FIELD LANE-HESLINGTON FIELD LANE-HESLINGTON FIFTH AVENUE  3 2 2 0 FILEY TERRACE FIFTH AVENUE FINSUERY STREET FINSUERY STREET PINSUERY STREET PORTOURT-STRENACE PORTOURT-STRENACE PORTOURT-STRENALL PORTOURT-STREET				
FIELD LANE-HESLINGTON 1 0 12 FIFTH AVENUE 3 2 0 FILEY TERRACE 1 1 5 10 FINKLE STREET 2 1 0 FINSBURY STREET 0 9 9 0 FIRST AVENUE 0 3 2 2 FISHERGATE 1 120 53 59 FITZROY TERRACE 1 0 0 9 1 FOREST COURT-STRENSALL 0 0 0 1 FOREST COURT-STRENSALL 0 0 0 2 FOSS BANK 1 0 0 2 FOSS BANK 1 1 0 2 FOSS GATE 227 292 234 FOSSWAY 6 1 0 FOUNTAYNE STREET 93 64 37 FOURTH AVENUE 1 0 0 FRANCES STREET 6 4 6 1 0 FOUNTAYNE STREET 93 64 37 FOURTH AVENUE 1 0 0 0 FRANCES STREET 97 115 98 FULFORD CROSS 0 1 1 0 11 23 FRONT STREET 97 115 98 FULFORD CROSS 0 1 0 1 0 FULFORD CROSS 0 1 0 1 0 GARDEN STREET 97 13 3 2 3 GARDEN STREET 90 3 63 39 179 GARDEN STREET 90 1 2 2 GARPIELD TERRACE 13 2 3 GARDEN STREET 0 1 0 1 0 GARDEN STREET 0 1 0 0 4 GARDEN STREET 0 0 1 0 0 4 GARDEN STREET 0 0 1 0 0 0 0 0 0 0 0 0 0 0 0 0 0 0 0				
FIFTH AVENUE FIRST TERET FINKLE STREET PINSBURY STREET PINSBUR				
FILEY TERRACE FINSULRY STREET FINSULRY STREET  0 9 0 FIRST AVENUE FISHERGATE FISHERGATE FISHERGATE FISHERGATE FISHERGATE FISHERGATE FORDS TERRACE FORDS TERRACE FOSS BANK FOSSWAY FOSSWAY FOSSWAY FOSSWAY FOSSWAY FOSSWAY FORD FORDS FOLLED FORD FORDS FOLLED		•		
FINKLE STREET				_
FINSBURY STREET FIRST AVENUE FIRST AVENUE FISHERGATE 1120 53 59 FITZROY TERRACE 11 0 0 0 FILEMING AVE 0 0 0 1 FOREST COURT-STRENSALL 0 0 0 2 FOSS BANK 1 0 0 2 FOSS BANK 1 1 0 2 FOSS ISLANDS ROAD 17 27 28 FOSSGATE 227 292 234 FOSSWAY 6 1 0 6 1 0 FOUNTAYNE STREET 93 64 37 FOURTH AVENUE 1 0 FRANCES STREET 6 4 6 4 6 FREDERIC STREET 10 11 23 FRONT STREET 97 115 98 FULFORD CROSS 0 1 0 1 0 FULFORD ROAD 26 67 GARDEN PLACE 36 36 39 179 GARDEN STREET 40 63 50 GARDEN STREET 40 63 63 63 63 179 GARDEN STREET 50 64 63 63 63 63 63 63 63 63 63 63 63 63 63				
FIRST AVENUE FIRST ERGATE FISHERGATE FITZPROY TERRACE 1 0 0 0 FILEMING AVE 0 0 0 1 FOREST COURT-STRENSALL 0 0 0 2 FOSS BANK 1 0 2 FOSS BANK 1 1 0 2 FOSS SILANDS ROAD 17 27 28 FOSSGATE FOSSWAY 6 1 0 0 FOUNTANNE STREET 93 64 37 FOURTH AVENUE 1 0 0 0 FRANCES STREET 6 4 6 4 6 FREDERIC STREET 97 115 98 FULFORD CROSS 0 1 0 1 0 FULFORD CROSS 0 1 1 0 4 GARDEN PLACE 36 39 179 GARDEN STREET 40 63 50 GARDEN STREET 40 64 64 GARDEN STREET 40 64 64 GARDEN STREET 40 65 65 GARDEN STREET 40 65				
FISHERGATE FITZROY TERRACE FILEMING AVE FOREST COURT-STRENSALL O 0 0 1 FOREST COURT-STRENSALL O 0 0 2 FOSS BANK 1 1 0 2 FOSSGATE 227 292 234 FOSSWAY 6 1 0 FOUNTAYNE STREET 93 64 37 FOUNTAYNE STREET 93 64 46 FREDERIC STREET 6 46 6 4 6 FREDERIC STREET 97 115 98 FRULFORD CROSS 0 1 0 FULFORD CROSS 0 1 0 FULFORD ROAD 26 7 13 GALE LANE 10 0 GARDEN STREET 40 63 39 179 GARDEN STREET 40 63 63 91 179 GARDEN STREET 97 11 0 11 0 12 0 GARDEN STREET 97 11 0 0 1 0 0 1 0 0 1 0 0 0 1 0 0 0 0 0				
FITZROY TERRACE FILEMING AVE FOREST COURT-STRENSALL FOSS BANK 1 0 2 FOSS BANK 1 1 0 2 FOSS BISLANDS ROAD 17 27 28 FOSSGATE FOSSGATE 227 292 234 FOSSWAY 6 1 0 FOUNTAYNE STREET 93 64 37 FOUNTH AVENUE 1 0 0 FRANCES STREET 6 4 6 FREDERIC STREET 97 115 98 FRULFORD CROSS 0 1 10 FULFORD CROSS 0 1 0 FULFORD CROSS 0 1 0 GARDEN STREET 40 63 50 GARDEN S				
FLEMING AVE FOREST COURT-STRENSALL FORSS BANK 1 0 0 2 FOSS BANK 1 1 0 2 FOSS ISLANDS ROAD 17 27 28 FOSSGATE FOSSWAY FOSSWAY 6 1 0 0 0 0 2 FOSSGATE FOSSWAY FOSSWAY 6 1 0 0 0 0 0 0 0 2 FOSS ISLANDS ROAD 17 27 28 FOSSWAY FOSSWAY 6 1 0 0 0 0 0 0 0 0 0 0 0 0 0 0 0 0 0 0				
FOREST COURT-STRENSALL  FOSS BANK  1 0 2 FOSS BANK  1 1 0 2 FOSS BANK  FOSS BANK  1 1 0 2 FOSS BANK  1 0 7 FOSS BANK  1 1 0 2 FOSS BANK  1 0 0 0 0 0 FOSS		-		
FOSS BANK  FOSS ISLANDS ROAD  FOSSGATE  FOSSGATE  227  292  234  FOSSWAY  6  1  0  FOUNTAYNE STREET  93  64  37  FOURTH AVENUE  1  0  FRANCES STREET  6  4  6  FREDERIC STREET  10  11  23  FRONT STREET  97  115  98  FULFORD CROSS  0  1  0  1  0  FULFORD ROAD  36ALE LANE  10  0  4  GARDEN PLACE  36  39  179  GARDEN STREET  40  63  50  GARDEN STREET  97  179  GARDEN STREET  40  63  GARLELD TERRACE  13  GARLAND STREET  97  10  10  4  GARRIET TERRACE  10  6  6  7  13  6  6  7  10  10  6  6  7  10  10  6  6  7  10  10  10  10  10  10  10  10  10		_		
FOSS ISLANDS ROAD  FOSSGATE  FOSSGATE  FOSSWAY  FOUNTAYNE STREET				-
FOSSGATE FOSSWAY FOSSWAY FOSSWAY FOUNTAYNE STREET FOUNTH AVENUE FOUNTH AVENUE FOUNTH AVENUE FRANCES STREET FOUNTH AVENUE FRANCES STREET FOUNT STREET FOUNT STREET FOUNT STREET FULFORD CROSS FOUNT STREET FULFORD CROSS FOUNT STREET FULFORD ROAD FOUNT STREET FULFORD ROAD FOUNT STREET FULFORD ROAD FOUNT STREET FULFORD ROAD FOUNT STREET FOUNT STRE		-	_	
FOSSWAY FOUNTAYNE STREET FOUNTAYNE STREET FOUNTH AVENUE FRANCES STREET FOR FOUNTH AVENUE FRANCES STREET FOR FREDERIC STREET FRONT STREET FOR STREET FULFORD CROSS FULFORD CROSS FULFORD ROAD FULFOR ROAD FULFORD ROAD FULFORD ROAD FULFORD ROAD FULFORD ROAD FULFOR ROAD FULFORD ROAD FULFORD ROAD FULFORD ROAD FULFORD ROAD FULFOR ROAD FULFORD ROAD FULFORD ROAD FULFORD ROAD FULFORD ROAD FULFOR ROAD FULFORD ROAD FULFORD ROAD FULFORD ROAD FULFORD ROAD FULFOR ROAD FULFORD ROAD FULFORD ROAD FULFORD ROAD FULFORD ROAD FULFOR ROAD FULFORD ROAD FULFORD ROAD FULFORD ROAD FULFORD ROAD FULFOR ROAD FULFORD ROAD FULFORD ROAD FULFORD ROAD FULFORD ROAD FULFOR ROAD FULFORD ROAD FULFOR ROAD FULFOR ROAD FULFORD ROAD FULFORD ROAD FULFORD ROAD FULFOR ROAD FULFOR ROAD FULFORD ROAD FULFOR ROA				
FOUNTAYNE STREET 93 64 37 FOURTH AVENUE 1 0 0 FRANCES STREET 6 4 4 6 FREDERIC STREET 10 11 23 FRONT STREET 97 115 98 FULFORD CROSS 0 1 0 1 0 FULFORD ROAD 26 7 13 GALE LANE 10 0 4 GARDEN PLACE 36 39 179 GARDEN STREET 40 63 50 GARDEN STREET 97 12 GARDEN STREET 97 13 GARDEN STREET 97 10 0 1 0 0 1 0 0 1 0 0 0 1 0 0 0 0 1 0				
FOURTH AVENUE FRANCES STREET FREDERIC STREET FRONT STREET FRONT STREET FOULFORD CROSS TULFORD CROSS TULFORD ROAD FULFORD ROAD GARDEN PLACE GARDEN PLACE GARDEN STREET FULFORD STREET FULFOR STREET FULFORD STREET FULFOR			•	_
FRANCES STREET         6         4         6           FREDERIC STREET         10         11         23           FRONT STREET         97         115         98           FULFORD CROSS         0         1         0           FULFORD ROAD         26         7         13           GALE LANE         10         0         4           GARDEN PLACE         36         39         179           GARDEN STREET         40         63         50           GARDEN STREET SERVICE RD         2         1         2           GARFIELD TERRACE         13         2         3         3           GARLAND STREET         0         1         0				
FREDERIC STREET 10 11 23 FRONT STREET 97 115 98 FULFORD CROSS 0 1 0 1 0 FULFORD ROAD 26 7 13 GALE LANE 10 0 4 GARDEN PLACE 36 39 179 GARDEN STREET 40 63 50 GARDEN STREET 40 63 50 GARDEN STREET 50 1 2 1 2 GARFIELD TERRACE 13 2 3 GARLAND STREET 0 1 0 1 0 GARNET TERRACE 7 1 1 1 GEORGE CAYLEY DRIVE-CLIFTON WITHOUT 3 0 0 GEORGE COURT 6 2 3 GEORGE HUDSON STREET 2 0 1 GEORGE STREET 10 1 1 GLADSTONE STREET-ACOMB 18 6 4 GLADSTONE STREET-HUNTINGTON ROAD 3 6 4 GLEN AVENUE 14 10 11 GLEN ROAD 16 21 36 GLENCOE STREET 0 0 1 GOODRAMGATE 254 256 240 GONDON STREET 1 10 5 3 GRANARY COURT 18 18 15 18 GRANARY COURT 14 4 4 4 3 GRANARY COURT 14 8 3 GRANARY COURT 15 5 2				
FRONT STREET 97 115 98 FULFORD CROSS 0 1 1 0 FULFORD ROAD 26 7 13 GALE LANE 10 0 4 GARDEN PLACE 36 39 179 GARDEN STREET 40 63 50 GARDEN STREET 40 63 50 GARDEN STREET 5ERVICE RD 2 1 2 GARFIELD TERRACE 13 2 3 GARLAND STREET 0 1 0 1 0 GARNET TERRACE 2 0 0 GARTH TERRACE 2 0 0 GARTH TERRACE 7 1 1 GEORGE CAYLEY DRIVE-CLIFTON WITHOUT 3 0 0 GEORGE COURT 6 2 3 GEORGE HUDSON STREET 2 0 1 GEORGE STREET 109 76 85 GILLAMOOR AVENUE 0 1 1 GILLYGATE 22 11 21 GLADSTONE STREET-HUNTINGTON ROAD 3 6 4 GLADSTONE STREET-HUNTINGTON ROAD 16 21 36 GLEN ROAD 17 38 GRANARY COURT 18 15 18 GRANARY STREET 1 4 4 8 3 GRANARY STREET 1 4 8 3 GRANARY STREET 1 4 4 8 3 GRANARY STREET 1 5 5 2			-	+
FULFORD CROSS         0         1         0           FULFORD ROAD         26         7         13           GALE LANE         10         0         4           GARDEN PLACE         36         39         179           GARDEN STREET         40         63         50           GARDEN STREET SERVICE RD         2         1         2           GARFIELD TERRACE         13         2         3           GARLAND STREET         0         1         0         0           GARNET TERRACE         2         0         0         0           GARTH TERRACE         7         1         1         1         0         1         1         0         0         1         1         1         0         0         1         1         1         0         0         1         1         1         1         0         0         1				
FULFORD ROAD         26         7         13           GALE LANE         10         0         4           GARDEN PLACE         36         39         179           GARDEN STREET         40         63         50           GARDEN STREET SERVICE RD         2         1         2           GARFIELD TERRACE         13         2         3           GARLAND STREET         0         1         0           GARLAND STREET         2         0         0           GARTH TERRACE         7         1         1           GEORGE CAYLEY DRIVE-CLIFTON WITHOUT         3         0         0           GEORGE COURT         6         2         3           GEORGE HUDSON STREET         2         0         1           GEORGE STREET         109         76         85           GILLAMOOR AVENUE         0         1         1           GILLYGATE         22         11         21           GLADSTONE STREET-ACOMB         18         6         4           GLEN AVENUE         14         10         11           GLEN ROAD         16         21         36           GLENCOE STREET				
GALE LANE       10       0       4         GARDEN PLACE       36       39       179         GARDEN STREET       40       63       50         GARDEN STREET SERVICE RD       2       1       2         GARFIELD TERRACE       13       2       3         GARLAND STREET       0       1       0         GARNET TERRACE       2       0       0         GARTH TERRACE       7       1       1         GEORGE CAYLEY DRIVE-CLIFTON WITHOUT       3       0       0         GEORGE COURT       6       2       3         GEORGE HUDSON STREET       2       0       1         GEORGE STREET       109       76       85         GILLAMOOR AVENUE       0       1       1         GILLYGATE       22       11       21         GLADSTONE STREET-HUNTINGTON ROAD       3       6       4         GLEN AVENUE       14       10       11         GLEN ROAD       16       21       36         GLENCOE STREET       0       0       1         GOODRAMGATE       254       256       240         GORDON STREET       10       5				
GARDEN PLACE       36       39       179         GARDEN STREET       40       63       50         GARDEN STREET SERVICE RD       2       1       2         GARFIELD TERRACE       13       2       3         GARLAND STREET       0       1       0         GARNET TERRACE       2       0       0         GARTH TERRACE       7       1       1         GEORGE CAYLEY DRIVE-CLIFTON WITHOUT       3       0       0         GEORGE COURT       6       2       3         GEORGE HUDSON STREET       2       0       1         GEORGE STREET       109       76       85         GILLAMOOR AVENUE       0       1       1         GILLYGATE       22       11       21         GLADSTONE STREET-ACOMB       18       6       4         GLADSTONE STREET-HUNTINGTON ROAD       3       6       4         GLEN AVENUE       14       10       11         GLEN ROAD       16       21       36         GLENCOE STREET       0       0       1         GOODRAMGATE       254       256       240         GORDON STREET       10				
GARDEN STREET       40       63       50         GARDEN STREET SERVICE RD       2       1       2         GARFIELD TERRACE       13       2       3         GARLAND STREET       0       1       0         GARNET TERRACE       2       0       0         GARTH TERRACE       7       1       1         GEORGE CAYLEY DRIVE-CLIFTON WITHOUT       3       0       0         GEORGE COURT       6       2       3         GEORGE HUDSON STREET       2       0       1         GEORGE STREET       109       76       85         GILLAMOOR AVENUE       0       1       1         GILLYGATE       22       11       21         GLADSTONE STREET-ACOMB       18       6       4         GLADSTONE STREET-HUNTINGTON ROAD       3       6       4         GLEN AVENUE       14       10       11         GLEN ROAD       16       21       36         GLENCOE STREET       0       0       1         GOODRAMGATE       254       256       240         GORDON STREET       10       5       3         GRANARY COURT       18 <t< td=""><td></td><td></td><td></td><td>-</td></t<>				-
GARDEN STREET SERVICE RD       2       1       2         GARFIELD TERRACE       13       2       3         GARLAND STREET       0       1       0         GARNET TERRACE       2       0       0         GARTH TERRACE       7       1       1         GEORGE CAYLEY DRIVE-CLIFTON WITHOUT       3       0       0         GEORGE COURT       6       2       3         GEORGE HUDSON STREET       2       0       1         GEORGE STREET       109       76       85         GILLAMOOR AVENUE       0       1       1         GILLYGATE       22       11       21         GLADSTONE STREET-ACOMB       18       6       4         GLADSTONE STREET-HUNTINGTON ROAD       3       6       4         GLEN ROAD       16       21       36         GLEN ROAD       16       21       36         GLENCOE STREET       0       0       1         GOODRAMGATE       254       256       240         GORDON STREET       10       5       3         GRANARY COURT       18       15       18         GRANGE STREET       4       4				
GARFIELD TERRACE       13       2       3         GARLAND STREET       0       1       0         GARNET TERRACE       2       0       0         GARTH TERRACE       7       1       1         GEORGE CAYLEY DRIVE-CLIFTON WITHOUT       3       0       0         GEORGE COURT       6       2       3         GEORGE HUDSON STREET       2       0       1         GEORGE STREET       109       76       85         GILLAMOOR AVENUE       0       1       1         GILLYGATE       22       11       21         GLADSTONE STREET-ACOMB       18       6       4         GLEN AVENUE       14       10       11         GLEN ROAD       3       6       4         GLEN ROAD       16       21       36         GLENCOE STREET       0       0       1         GOODRAMGATE       254       256       240         GORDON STREET       10       5       3         GRANARY COURT       18       15       18         GRANGE GARTH       4       4       3         GRANVILLE TERRACE       7       5       2 </td <td></td> <td></td> <td></td> <td></td>				
GARLAND STREET       0       1       0         GARNET TERRACE       2       0       0         GARTH TERRACE       7       1       1         GEORGE CAYLEY DRIVE-CLIFTON WITHOUT       3       0       0         GEORGE COURT       6       2       3         GEORGE HUDSON STREET       2       0       1         GEORGE STREET       109       76       85         GILLAMOOR AVENUE       0       1       1         GILLYGATE       22       11       21         GLADSTONE STREET-ACOMB       18       6       4         GLADSTONE STREET-HUNTINGTON ROAD       3       6       4         GLEN AVENUE       14       10       11         GLEN ROAD       16       21       36         GLENCOE STREET       0       0       1         GOODRAMGATE       254       256       240         GORDON STREET       10       5       3         GRANARY COURT       18       15       18         GRANGE GARTH       4       4       4       3         GRANGE STREET       4       8       3         GRANVILLE TERRACE       7			-	
GARNET TERRACE       2       0       0         GARTH TERRACE       7       1       1         GEORGE CAYLEY DRIVE-CLIFTON WITHOUT       3       0       0         GEORGE COURT       6       2       3         GEORGE HUDSON STREET       2       0       1         GEORGE STREET       109       76       85         GILLAMOOR AVENUE       0       1       1         GILLYGATE       22       11       21         GLADSTONE STREET-ACOMB       18       6       4         GLADSTONE STREET-HUNTINGTON ROAD       3       6       4         GLEN AVENUE       14       10       11         GLEN ROAD       16       21       36         GLENCOE STREET       0       0       1         GOODRAMGATE       254       256       240         GORDON STREET       10       5       3         GRANARY COURT       18       15       18         GRANGE GARTH       4       4       4       3         GRANGE STREET       4       8       3         GRANVILLE TERRACE       7       5       2			2	
GARTH TERRACE       7       1       1         GEORGE CAYLEY DRIVE-CLIFTON WITHOUT       3       0       0         GEORGE COURT       6       2       3         GEORGE HUDSON STREET       2       0       1         GEORGE STREET       109       76       85         GILLAMOOR AVENUE       0       1       1         GILLYGATE       22       11       21         GLADSTONE STREET-ACOMB       18       6       4         GLADSTONE STREET-HUNTINGTON ROAD       3       6       4         GLEN AVENUE       14       10       11         GLEN ROAD       16       21       36         GLENCOE STREET       0       0       1         GOODRAMGATE       254       256       240         GORDON STREET       10       5       3         GRANARY COURT       18       15       18         GRANGE GARTH       4       4       4       3         GRANGE STREET       4       8       3         GRANVILLE TERRACE       7       5       2				
GEORGE CAYLEY DRIVE-CLIFTON WITHOUT       3       0       0         GEORGE COURT       6       2       3         GEORGE HUDSON STREET       2       0       1         GEORGE STREET       109       76       85         GILLAMOOR AVENUE       0       1       1         GILLYGATE       22       11       21         GLADSTONE STREET-ACOMB       18       6       4         GLADSTONE STREET-HUNTINGTON ROAD       3       6       4         GLEN AVENUE       14       10       11         GLEN ROAD       16       21       36         GLENCOE STREET       0       0       1         GOODRAMGATE       254       256       240         GORDON STREET       10       5       3         GRANARY COURT       18       15       18         GRANGE GARTH       4       4       4       3         GRANGE STREET       4       8       3         GRANVILLE TERRACE       7       5       2		2	0	0
GEORGE COURT       6       2       3         GEORGE HUDSON STREET       2       0       1         GEORGE STREET       109       76       85         GILLAMOOR AVENUE       0       1       1         GILLYGATE       22       11       21         GLADSTONE STREET-ACOMB       18       6       4         GLADSTONE STREET-HUNTINGTON ROAD       3       6       4         GLEN AVENUE       14       10       11         GLEN ROAD       16       21       36         GLENCOE STREET       0       0       1         GOODRAMGATE       254       256       240         GORDON STREET       10       5       3         GRANARY COURT       18       15       18         GRANGE GARTH       4       4       4       3         GRANGE STREET       4       8       3         GRANVILLE TERRACE       7       5       2	GARTH TERRACE	7	1	1
GEORGE HUDSON STREET       2       0       1         GEORGE STREET       109       76       85         GILLAMOOR AVENUE       0       1       1         GILLYGATE       22       11       21         GLADSTONE STREET-ACOMB       18       6       4         GLADSTONE STREET-HUNTINGTON ROAD       3       6       4         GLEN AVENUE       14       10       11         GLEN ROAD       16       21       36         GLENCOE STREET       0       0       1         GOODRAMGATE       254       256       240         GORDON STREET       10       5       3         GRANARY COURT       18       15       18         GRANGE GARTH       4       4       4       3         GRANGE STREET       4       8       3         GRANVILLE TERRACE       7       5       2		3	0	0
GEORGE STREET       109       76       85         GILLAMOOR AVENUE       0       1       1         GILLYGATE       22       11       21         GLADSTONE STREET-ACOMB       18       6       4         GLADSTONE STREET-HUNTINGTON ROAD       3       6       4         GLEN AVENUE       14       10       11         GLEN ROAD       16       21       36         GLENCOE STREET       0       0       1         GOODRAMGATE       254       256       240         GORDON STREET       10       5       3         GRANARY COURT       18       15       18         GRANGE GARTH       4       4       4       3         GRANGE STREET       4       8       3         GRANVILLE TERRACE       7       5       2	GEORGE COURT	6	2	3
GILLAMOOR AVENUE       0       1       1         GILLYGATE       22       11       21         GLADSTONE STREET-ACOMB       18       6       4         GLADSTONE STREET-HUNTINGTON ROAD       3       6       4         GLEN AVENUE       14       10       11         GLEN ROAD       16       21       36         GLENCOE STREET       0       0       1         GOODRAMGATE       254       256       240         GORDON STREET       10       5       3         GRANARY COURT       18       15       18         GRANGE GARTH       4       4       4       3         GRANGE STREET       4       8       3         GRANVILLE TERRACE       7       5       2	GEORGE HUDSON STREET	2	0	1
GILLYGATE       22       11       21         GLADSTONE STREET-ACOMB       18       6       4         GLADSTONE STREET-HUNTINGTON ROAD       3       6       4         GLEN AVENUE       14       10       11         GLEN ROAD       16       21       36         GLENCOE STREET       0       0       1         GOODRAMGATE       254       256       240         GORDON STREET       10       5       3         GRANARY COURT       18       15       18         GRANGE GARTH       4       4       4       3         GRANGE STREET       4       8       3         GRANVILLE TERRACE       7       5       2	GEORGE STREET	109	76	85
GLADSTONE STREET-ACOMB       18       6       4         GLADSTONE STREET-HUNTINGTON ROAD       3       6       4         GLEN AVENUE       14       10       11         GLEN ROAD       16       21       36         GLENCOE STREET       0       0       1         GOODRAMGATE       254       256       240         GORDON STREET       10       5       3         GRANARY COURT       18       15       18         GRANGE GARTH       4       4       3         GRANGE STREET       4       8       3         GRANVILLE TERRACE       7       5       2	GILLAMOOR AVENUE	0	1	1
GLADSTONE STREET-HUNTINGTON ROAD       3       6       4         GLEN AVENUE       14       10       11         GLEN ROAD       16       21       36         GLENCOE STREET       0       0       1         GOODRAMGATE       254       256       240         GORDON STREET       10       5       3         GRANARY COURT       18       15       18         GRANGE GARTH       4       4       3         GRANGE STREET       4       8       3         GRANVILLE TERRACE       7       5       2	GILLYGATE	22	11	21
GLEN AVENUE       14       10       11         GLEN ROAD       16       21       36         GLENCOE STREET       0       0       1         GOODRAMGATE       254       256       240         GORDON STREET       10       5       3         GRANARY COURT       18       15       18         GRANGE GARTH       4       4       3         GRANGE STREET       4       8       3         GRANVILLE TERRACE       7       5       2	GLADSTONE STREET-ACOMB	18	6	4
GLEN ROAD       16       21       36         GLENCOE STREET       0       0       1         GOODRAMGATE       254       256       240         GORDON STREET       10       5       3         GRANARY COURT       18       15       18         GRANGE GARTH       4       4       3         GRANGE STREET       4       8       3         GRANVILLE TERRACE       7       5       2	GLADSTONE STREET-HUNTINGTON ROAD	3	6	4
GLENCOE STREET       0       0       1         GOODRAMGATE       254       256       240         GORDON STREET       10       5       3         GRANARY COURT       18       15       18         GRANGE GARTH       4       4       3         GRANGE STREET       4       8       3         GRANVILLE TERRACE       7       5       2	GLEN AVENUE	14	10	11
GOODRAMGATE       254       256       240         GORDON STREET       10       5       3         GRANARY COURT       18       15       18         GRANGE GARTH       4       4       3         GRANGE STREET       4       8       3         GRANVILLE TERRACE       7       5       2	GLEN ROAD	16	21	36
GORDON STREET       10       5       3         GRANARY COURT       18       15       18         GRANGE GARTH       4       4       3         GRANGE STREET       4       8       3         GRANVILLE TERRACE       7       5       2	GLENCOE STREET	0	0	1
GRANARY COURT       18       15       18         GRANGE GARTH       4       4       3         GRANGE STREET       4       8       3         GRANVILLE TERRACE       7       5       2	GOODRAMGATE	254	256	240
GRANGE GARTH       4       4       3         GRANGE STREET       4       8       3         GRANVILLE TERRACE       7       5       2	GORDON STREET	10	5	3
GRANGE STREET         4         8         3           GRANVILLE TERRACE         7         5         2	GRANARY COURT	18	15	18
GRANVILLE TERRACE 7 5 2		4		
GRANVILLE TERRACE 7 5 2	GRANGE STREET	4	8	3
				-

	2005 - 06	2006 - 07	2007 - 08
GRAY STREET	13	10	8
GREEN DYKES LANE	30	29	63
GREEN LANE-ACOMB	5	5	0
GREEN LANE-CLIFTON WITHOUT	2	0	0
GREENCLIFFE DRIVE	2	6	10
GREENFIELDS	0	2	0
GROSVENOR ROAD	43	44	16
GROSVENOR TERRACE	89	47	36
GROVE VIEW	1	3	1
GROVES LANE	1	2	4
HALEY'S TERRACE	26	10	3
HALLFIELD ROAD	6	0	0
HAMBLETON AVENUE-OSBALDWICK	0	1	0
HAMBLETON TERRACE	50	62	50
HAMILTON DRIVE	2	0	1
HAMILTON DRIVE EAST	1	0	0
HAMPDEN STREET	28	26	45
HANOVER STREET EAST	0	2	3
HANOVER STREET WEST	2	1	1
HANSOM PLACE	9	6	0
HARCOURT STREET	13	5	21
HARTOFT STREET	4	5	3
HAUGHTON ROAD	0	0	3
HAWTHORN GROVE	6	4	2
HAWTHORN STREET	11	7	23
HAXBY ROAD	29	30	23
HAXBY ROAD/HAMBLETON TERRACE	1	2	3
HEBDEN RISE	2	0	0
HERBERT STREET	4	1	2
HESLINGTON LANE-FULFORD	9	3	3
HESLINGTON ROAD	19	9	8
HETHERTON STREET	0	1	0
HEWORTH GREEN	19	15	10
HEWORTH HALL DRIVE	1	1	1
HEWORTH PLACE	0	2	3
HEWORTH ROAD	22	5	2
HEWORTH VILLAGE	95	54	26
HIGH OUSEGATE	35	29	38
HIGH PETERGATE	248	173	187
HIGH PETERGATE/PRECENTOR'S COURT ACCESS ROAD	0	1	0
HIGHCLIFFE COURT	1	3	1
HILDA STREET			
	1	0	0
HILL STREET	0	0	2
HOB MOOR TERRACE	1	0	3
HOBGATE	1	0	0
HOLGATE BRIDGE GARDENS	4	1	1
HOLGATE PARK DRIVE	0	4	8
HOLGATE ROAD	26	11	19
HOPE STREET	37	17	14
HOPE STREET CUL DE SAC	16	3	9
HORNER STREET	5	0	4

HORSMAN AVENUE		2005 - 06	2006 - 07	2007 - 08
HOSPITAL FIELDS ROAD	HORSMAN AVENUE			
HOWARD STREET  HOWE HILL CLOSE  O 2 0  HOWE HILL ROAD  1 0 6  HOWE STREET  2 4 1  HUDSON STREET  0 4 0  HULL ROAD  HULL ROAD  HULL ROAD  HULL ROAD  HULL ROAD  2 3 3  HUNGATE (OFF ST SAVIOURGATE)  HUNGATE (OFF THE STONEBOW)  HUNGATE (OFF THE STONEBOW)  HUNTERS WAY  1 0 0  HUNTINGTON MEWS  0 0 7  HUNTINGTON MEWS  0 0 0 7  HUNTINGTON ROAD  HUNTINGTON  HUN				10
HOWE HILL CLOSE  HOWE FILL ROAD  HOWE STREET  LO  HULL ROAD  HUNGATE (OFF ST SAVIOURGATE)  HUNGATE (OFF THE STONEBOW)  CROSS STAITH  HUNTINGTON MEWS  HUNT COURT  HUNTINGTON MEWS  HUNTINGTON MEWS  HUNTINGTON ROAD  HUNTINGTON ROAD  HOWE STREET  HUNOVATION CLOSE-HESLINGTON  LO  JAMES STREET  JAMES NICHOLSON LINK-CLIFTON WITHOUT  JAMES STREET  JAMES NICHOLSON LINK-CLIFTON WITHOUT  JAMES STREET  JULIEA TO A A COMMAN A COMMA				
HOWE HILL ROAD HOWE STREET				
HOWE STREET				
HUDSON STREET HULL ROAD 12 3 3 3 HULL ROAD 2 3 3 3 HUNGATE (OFF ST SAVIOURGATE) HUNGATE (OFF THE STONEBOW) 26 56 2 HUNT COURT 0 3 0 HUNTERS WAY 1 0 0 HUNTINGTON MEWS 0 0 0 7 HUNTINGTON ROAD 63 82 63 HYRST GROVE 3 0 0 INMAN TERRACE 11 7 0 INNOVATION CLOSE-HESLINGTON 2 2 2 2 INNOVATION WAY-HESLINGTON 65 35 41 INTAKE AVENUE 0 0 0 4 JACKSON STREET 10 15 5 JAMES NICHOLSON LINK-CLIFTON WITHOUT 1 0 0 JAMIESON TERRACE 0 1 1 0 0 JEWBURY 0 3 0 0 JULIA AVENUE-HUNTINGTON 5 1 0 JUCKEY LANE-HUNTINGTON 7 0 JULIA AVENUE-HUNTINGTON 9 0 0 3 LEWSTATH 1 2 0 KATHRYN AVENUE-HUNTINGTON 1 2 0 KING STREET 1 2 0 KATHRYN AVENUE-HUNTINGTON 1 1 2 0 KING STREET 1 2 0 KATHRYN AVENUE-HUNTINGTON 1 1 2 0 KING STREET 1 2 0 KING'S SQUARE 1 37 28 29 KING'S STAITH 1 84 50 21 KING'S STAITH 1 1 0 1 1 0 1 1 C 1 1 0 1 1 C 2 1 1 0 1 1 C 2 1 1 0 1 1 C 3 3 1 C 3		•		
HULL ROAD HUNGATE (OFF ST SAVIOURGATE) HUNGATE (OFF ST SAVIOURGATE) HUNGATE (OFF THE STONEBOW)  26 56 2 HUNT COURT 0 3 0 HUNTERS WAY 1 0 0 7 HUNTINGTON MEWS 0 0 0 7 HUNTINGTON ROAD 63 82 63 HYRST GROVE 3 0 0 INMAN TERRACE 111 7 0 INNOVATION CLOSE-HESLINGTON 2 2 2 2 INNOVATION WAY-HESLINGTON 10 5 35 4 INTAKE AVENUE 10 0 0 4 JACKSON STREET 10 15 5 JAMES STREET 11 7 0 JAMIESON TERRACE 10 4 0 JEWBURY 10 0 3 0 JOCKEY LANE-HUNTINGTON 15 1 0 JOCKEY LANE-HUNTINGTON 16 5 1 0 JULIA AVENUE-HUNTINGTON 17 0 JULIA AVENUE-HUNTINGTON 18 10 2 JULIA AVENUE-HUNTINGTON 19 0 3 JUBILEE TERRACE 10 7 0 JULIA AVENUE-HUNTINGTON 10 0 3 JUBILEE TERRACE 10 7 0 JULIA AVENUE-HUNTINGTON 10 0 3 JUSING STREET 11 0 0 JOCKSTALTH 11 0 0 JULIA AVENUE-HUNTINGTON 10 0 0 JULIA AVENUE-HUNTINGTON 11 0 0 JULIA AVENUE-HUNTINGTON 11 0 0 JULIA STREET 11 0 0 JULIA AVENUE-HUNTINGTON 11 0 0 JULIA STREET				-
HUNGATE (OFF ST SAVIOURGATE)  HUNGATE (OFF THE STONEBOW)  HUNT COURT  0 3 0  HUNTERS WAY 1 0 0 0  HUNTINGTON MEWS 0 0 0 7  HUNTINGTON MEWS 0 0 0 7  HUNTINGTON ROAD 63 82 63  HYRST GROVE 3 0 0  INMAN TERRACE 11 7 0  INNOVATION CLOSE-HESLINGTON 2 2 2 2  INNOVATION WAY-HESLINGTON 65 35 41  INTAKE AVENUE 0 0 4  JACKSON STREET 10 15 5  JAMES SICHOLSON LINK-CLIFTON WITHOUT 1 0 0  JAMES STREET 12 7 0  JAMIESON TERRACE 0 4 0  JOHN STREET 0 0 3  JOHN STREET 0 0 3  JUBILEE TERRACE 0 7 0  JULIA AVENUE-HUNTINGTON 3 0 2  KILBURN ROAD 1 2 0  KILBURN ROAD 1 2 0  KINGS STAITH KINGS STAITH KINGS STAITH KINGS STAITH KINGS STREET 7 3 4  KINGS STAITH 84 50 21  KINGS STREET 7 3 4  KINGS STAITH 87 22 18  LABURNUM GARTH 1 0 1  LANS DOWNE TERRACE 1 17 22 18  LABURNUM GARTH 1 0 1  LANS DOWNE TERRACE 1 1 0 1			-	
HUNGATE (OFF THE STONEBOW)         26         56         2           HUNT COURT         0         3         0           HUNTERS WAY         1         0         0           HUNTINGTON MEWS         0         0         7           HUNTINGTON ROAD         63         82         63           HYRST GROVE         3         0         0           INMONATION CLOSE-HESLINGTON         2         2         2           INNOVATION WAY-HESLINGTON         65         35         41           INTAKE AVENUE         0         0         4           JACKSON STREET         10         15         5           JAMES NICHOLSON LINK-CLIFTON WITHOUT         1         0         0           JAMIES STREET         12         7         0           JAMIES STREET         12         7         0           JUSINEER HUNTINGTON         5         1         0           JOCKEY LANE-HUNTINGTON         5         1         0           JUBILEE TERRACE         0         7         0           JUBILEE TERRACE         0         7         0           JUBILIA AVENUE-HUNTINGTON         3         2           KILBURN ROAD<				
HUNT COURT HUNTINGTON MEWS 1 0 0 HUNTINGTON MEWS 0 0 0 7 HUNTINGTON ROAD 63 82 63 HYRST GROVE 3 0 0 INMAN TERRACE 11 7 0 INNOVATION CLOSE-HESLINGTON 2 2 2 2 INNOVATION WAY-HESLINGTON 65 35 41 INTAKE AVENUE 0 0 0 4 JACKSON STREET 10 15 5 JAMES NICHOLSON LINK-CLIFTON WITHOUT 1 0 0 JAMES STREET 12 7 0 JAMES STREET 12 7 0 JUSHUBURY 0 3 0 JOCKEY LANE-HUNTINGTON 5 1 0 JOHN STREET 0 0 3 0 JUSHLEE TERRACE 0 7 0 JUSHLE TERRACE 0 7 0 KILBURN ROAD 1 2 0 KING'S SQUARE KING'S SQUARE KING'S STAITH 84 50 21 KING'S STAITH 84 50 21 KING'S STAITH 85 KING'S STAITH 86 50 21 KING'S STAITH 87 68 KING'S STAITH 88 50 21 KING'S STAITH 89 5 KITCHENER STREET 7 3 4 KNAVESMIRE CRESCENT 7 6 8 KNAVESMIRE CRESCENT 7 6 8 KNAVESMIRE ROAD 1 1 0 1 LADY PECKETT'S YARD 0 0 1 LANG AVENUE 1 0 1 LANG AVENUE 1 1 0 1 LANG STREET				
HUNTERS WAY HUNTINGTON MEWS  0 0 0 7 HUNTINGTON MEWS  0 0 0 7 HUNTINGTON ROAD 63 82 63 HYRST GROVE 3 0 0 INMAN TERRACE 111 7 0 INNOVATION CLOSE-HESLINGTON 2 2 2 2 INNOVATION WAY-HESLINGTON 65 35 41 INTAKE AVENUE 0 0 0 4 JACKSON STREET 10 15 5 JAMES NICHOLSON LINK-CLIFTON WITHOUT 1 1 0 0 JAMES STREET 12 7 0 JAMIESON TERRACE 0 4 0 3 0 0 3 0 JUBILES ON TERRACE 0 3 0 3 0 JUBILEE TERRACE 0 0 7 0 JULIA AVENUE-HUNTINGTON 3 0 JULIA AVENUE-HUNTINGTON 3 0 KILBURN ROAD 1 1 2 0 KATHRYN AVENUE-HUNTINGTON 3 2 9 0 KING STREET 252 196 166 KING'S SQUARE 37 28 29 KING'S STAITH 84 50 21 KING'S STAITH 84 50 21 KING'S STAITH 84 50 21 KING'S STAITH 85 KITCHENER STREET 7 3 4 KNAVESMIRE ROAD 1 1 0 1 1 1 1 0 1 1 1 1 0 1	,			
HUNTINGTON MEWS HUNTINGTON ROAD 63 82 63 HYRST GROVE 3 0 0 INMAN TERRACE 111 7 0 INNOVATION CLOSE-HESLINGTON 2 2 2 2 INNOVATION WAY-HESLINGTON 65 35 41 INTAKE AVENUE 0 0 0 4 JACKSON STREET 10 15 5 JAMES NICHOLSON LINK-CLIFTON WITHOUT 1 1 0 0 JAMES STREET 12 7 0 JAMIESON TERRACE 0 4 0 JEWBURY 0 3 0 JOCKEY LANE-HUNTINGTON 5 1 0 JOCKEY LANE-HUNTINGTON 5 1 0 JUBILEE TERRACE 0 7 0 JULIA AVENUE-HUNTINGTON 3 0 2 KATHRYN AVENUE-HUNTINGTON 3 0 2 KATHRYN AVENUE-HUNTINGTON 4 1 2 0 KILBURN ROAD 1 2 0 KILBURN ROAD 1 1 2 0 KING'S STAITH 84 50 21 KING'S STAITH 85 50 KITCHENER STREET 7 3 4 KING'S STAITH 86 50 21 KING'S STAITH 87 50 21 KING'S STAITH 88 50 21 KING'S STAITH 89 50 KITCHENER STREET 7 3 4 KNAVESMIRE CRESCENT 7 6 8 KNAVESMIRE ROAD 1 1 0 1 LADY PECKETT'S YARD 0 0 1 LADY PECKETT'S YARD 1 0 1 LANG AVENUE 1 0 1 LANG AVENUE 1 1 0 1 LANG STREET 1 0 0 2 3 LANG AVENUE 1 1 0 1				
HUNTINGTON ROAD 63 82 63 HYRST GROVE 3 0 0 INMAN TERRACE 11 7 0 INNOVATION CLOSE-HESLINGTON 2 2 2 2 INNOVATION WAY-HESLINGTON 65 35 41 INTAKE AVENUE 0 0 0 4 JACKSON STREET 10 15 5 JAMES NICHOLSON LINK-CLIFTON WITHOUT 1 0 0 JAMES STREET 12 7 0 JAMIESON TERRACE 0 0 4 0 JOCKEY LANE-HUNTINGTON 5 1 0 JOCKEY LANE-HUNTINGTON 5 1 0 JULIA AVENUE-HUNTINGTON 3 0 2 KATHRYN AVENUE-HUNTINGTON 3 0 2 KING STREET 2 0 0 7 KILBURN ROAD 1 1 2 0 KING STREET 2 0 0 KING STREET 3 0 0 KING STREET 4 0 0 0 3 KING STREET 5 0 0 7 KING STAITH 7 0 0 KING STAITH 8 4 50 21 KING'S SQUARE 8 4 50 21 KING'S STAITH B 8 5 KING'S STAITH 8 6 8 KNAVESMIRE ROAD 1 0 1 KYME STREET 7 1 3 4 KNAVESMIRE CRESCENT 17 6 8 KNAVESMIRE ROAD 1 0 1 LADY PECKETT'S YARD 1 0 0 1 LANSDOWNE TERRACE 1 0 1 1 LANS JULIA STREET 1 0 0 0 LANS JULIA STREET 1 17 22 18 LABURNUM GARTH 1 0 0 1 LANS JULIA STREET 1 17 22 18 LABURNUM GARTH 1 0 0 0 LANS JULIA STREET 1 17 22 18 LABURNUM GARTH 1 0 0 1 LANS JULIA STREET 1 0 0 2 3 LANG AVENUE 1 1 0 1 LANS JULIA STREET 1 0 0 2 3 LANG AVENUE 1 1 0 1 LANS JULIA STREET 1 0 0 2 3 LANG AVENUE 1 1 0 1 LANS JULIA STREET 1 0 0 2 3 LANG AVENUE 1 1 0 1 LANS JULIA STREET 1 1 1 0 LANS JULIA STREET 1 1 1 0 LANS J		-		
HYRST GROVE		_		-
INMAN TERRACE			82	63
INNOVATION CLOSE-HESLINGTON		3	0	0
INNOVATION WAY-HESLINGTON	INMAN TERRACE	11	7	0
NTAKE AVENUE	INNOVATION CLOSE-HESLINGTON	2	2	2
JACKSON STREET       10       15       5         JAMES NICHOLSON LINK-CLIFTON WITHOUT       1       0       0         JAMES STREET       12       7       0         JAMIESON TERRACE       0       4       0         JEWBURY       0       3       0         JOCKEY LANE-HUNTINGTON       5       1       0         JOHN STREET       0       0       3         JULIA AVENUE-HUNTINGTON       3       0       2         KATHRYN AVENUE-HUNTINGTON       32       9       0         KILBURN ROAD       1       2       0         KING'S SQUARE       37       28       29         KING'S SQUARE       37       28       29         KING'S STAITH       84       50       21         KINGS STAITH UPPER       41       81       95         KITCHENER STREET       7       3       4         KNAVESMIRE CRESCENT       17       6       8         KNAVESMIRE ROAD       1       0       1         KYME STREET       17       22       18         LABURNUM GARTH       0       0       1         LAMEL STREET       0       2	INNOVATION WAY-HESLINGTON	65	35	41
JAMES NICHOLSON LINK-CLIFTON WITHOUT       1       0       0         JAMES STREET       12       7       0         JAMIESON TERRACE       0       4       0         JEWBURY       0       3       0         JOCKEY LANE-HUNTINGTON       5       1       0         JOHN STREET       0       0       3         JULIA AVENUE-HUNTINGTON       3       0       2         KATHRYN AVENUE-HUNTINGTON       32       9       0         KILBURN ROAD       1       2       0         KING'S SQUARE       37       28       29         KING'S SQUARE       37       28       29         KING'S STAITH       84       50       21         KINGS STAITH UPPER       41       81       95         KITCHENER STREET       7       3       4         KNAVESMIRE CRESCENT       17       6       8         KNAVESMIRE ROAD       1       0       1         KYME STREET       17       22       18         LABURNUM GARTH       0       0       1         LAMEL STREET       0       2       3         LAMEL STREET       0       2	INTAKE AVENUE	0	0	4
JAMES STREET       12       7       0         JAMIESON TERRACE       0       4       0         JEWBURY       0       3       0         JOCKEY LANE-HUNTINGTON       5       1       0         JOHN STREET       0       0       3         JUBILEE TERRACE       0       7       0         JULIA AVENUE-HUNTINGTON       3       0       2         KATHRYN AVENUE-HUNTINGTON       32       9       0         KILBURN ROAD       1       2       0         KING STREET       252       196       166         KING'S SQUARE       37       28       29         KING'S STAITH       84       50       21         KINGS STAITH UPPER       41       81       95         KITCHENER STREET       7       3       4         KNAVESMIRE CRESCENT       17       6       8         KNAVESMIRE ROAD       1       0       1         KYME STREET       17       22       18         LABURNUM GARTH       0       0       1         LADY PECKETT'S YARD       0       0       1         LAME STREET       0       2       3	JACKSON STREET	10	15	5
JAMIESON TERRACE       0       4       0         JEWBURY       0       3       0         JOCKEY LANE-HUNTINGTON       5       1       0         JOHN STREET       0       0       3         JUBILEE TERRACE       0       7       0         JULIA AVENUE-HUNTINGTON       3       0       2         KATHRYN AVENUE-HUNTINGTON       32       9       0         KILBURN ROAD       1       2       0         KING STREET       252       196       166         KING'S SQUARE       37       28       29         KING'S STAITH       84       50       21         KINGS STAITH UPPER       41       81       95         KITCHENER STREET       7       3       4         KNAVESMIRE CRESCENT       17       6       8         KNAVESMIRE ROAD       1       0       1         KYME STREET       17       22       18         LABURNUM GARTH       0       0       1         LADY PECKETT'S YARD       0       0       1         LAMEL STREET       1       0       2       3         LANG AVENUE       1       0	JAMES NICHOLSON LINK-CLIFTON WITHOUT	1	0	0
JEWBURY       0       3       0         JOCKEY LANE-HUNTINGTON       5       1       0         JUBILEE TERRACE       0       7       0         JULIA AVENUE-HUNTINGTON       3       0       2         KATHRYN AVENUE-HUNTINGTON       32       9       0         KILBURN ROAD       1       2       0         KING STREET       252       196       166         KING'S SQUARE       37       28       29         KING'S STAITH       84       50       21         KINGS STAITH UPPER       41       81       95         KITCHENER STREET       7       3       4         KNAVESMIRE CRESCENT       17       6       8         KNAVESMIRE ROAD       1       0       1         KYME STREET       17       22       18         LABURNUM GARTH       0       0       1         LADY PECKETT'S YARD       0       0       1         LAMEL STREET       0       2       3         LANG AVENUE       1       0       1         LANSDOWNE TERRACE       22       17       18	JAMES STREET	12	7	0
JEWBURY       0       3       0         JOCKEY LANE-HUNTINGTON       5       1       0         JUBILEE TERRACE       0       7       0         JULIA AVENUE-HUNTINGTON       3       0       2         KATHRYN AVENUE-HUNTINGTON       32       9       0         KILBURN ROAD       1       2       0         KING STREET       252       196       166         KING'S SQUARE       37       28       29         KING'S STAITH       84       50       21         KINGS STAITH UPPER       41       81       95         KITCHENER STREET       7       3       4         KNAVESMIRE CRESCENT       17       6       8         KNAVESMIRE ROAD       1       0       1         KYME STREET       17       22       18         LABURNUM GARTH       0       0       1         LADY PECKETT'S YARD       0       0       1         LAMEL STREET       0       2       3         LANG AVENUE       1       0       1         LANSDOWNE TERRACE       22       17       18		0	4	0
JOCKEY LANE-HUNTINGTON         5         1         0           JOHN STREET         0         0         3           JUBILEE TERRACE         0         7         0           JULIA AVENUE-HUNTINGTON         3         0         2           KATHRYN AVENUE-HUNTINGTON         32         9         0           KILBURN ROAD         1         2         0           KINGS STREET         252         196         166           KING'S SQUARE         37         28         29           KING'S STAITH         84         50         21           KINGS STAITH UPPER         41         81         95           KITCHENER STREET         7         3         4           KNAVESMIRE CRESCENT         17         6         8           KNAVESMIRE ROAD         1         0         1           KYME STREET         17         22         18           LABURNUM GARTH         0         0         1           LAMEL STREET         0         2         3           LAMEL STREET         0         2         3           LANG AVENUE         1         0         1           LANSDOWNE TERRACE         22				
JOHN STREET       0       0       3         JUBILEE TERRACE       0       7       0         JULIA AVENUE-HUNTINGTON       3       0       2         KATHRYN AVENUE-HUNTINGTON       32       9       0         KILBURN ROAD       1       2       0         KING STREET       252       196       166         KING'S SQUARE       37       28       29         KING'S STAITH       84       50       21         KINGS STAITH UPPER       41       81       95         KITCHENER STREET       7       3       4         KNAVESMIRE CRESCENT       17       6       8         KNAVESMIRE ROAD       1       0       1         KYME STREET       17       22       18         LABURNUM GARTH       0       0       1         LADY PECKETT'S YARD       0       0       1         LAMEL STREET       0       2       3         LANG AVENUE       1       0       1         LANSDOWNE TERRACE       22       17       18				
JUBILEE TERRACE       0       7       0         JULIA AVENUE-HUNTINGTON       3       0       2         KATHRYN AVENUE-HUNTINGTON       32       9       0         KILBURN ROAD       1       2       0         KING STREET       252       196       166         KING'S SQUARE       37       28       29         KING'S STAITH       84       50       21         KINGS STAITH UPPER       41       81       95         KITCHENER STREET       7       3       4         KNAVESMIRE CRESCENT       17       6       8         KNAVESMIRE ROAD       1       0       1         KYME STREET       17       22       18         LABURNUM GARTH       0       0       1         LADY PECKETT'S YARD       0       0       1         LAMEL STREET       0       2       3         LANG AVENUE       1       0       1         LANSDOWNE TERRACE       22       17       18				
JULIA AVENUE-HUNTINGTON       3       0       2         KATHRYN AVENUE-HUNTINGTON       32       9       0         KILBURN ROAD       1       2       0         KING STREET       252       196       166         KING'S SQUARE       37       28       29         KING'S STAITH       84       50       21         KINGS STAITH UPPER       41       81       95         KITCHENER STREET       7       3       4         KNAVESMIRE CRESCENT       17       6       8         KNAVESMIRE ROAD       1       0       1         KYME STREET       17       22       18         LABURNUM GARTH       0       0       1         LADY PECKETT'S YARD       0       0       1         LAMEL STREET       0       2       3         LANG AVENUE       1       0       1         LANSDOWNE TERRACE       22       17       18				
KATHRYN AVENUE-HUNTINGTON       32       9       0         KILBURN ROAD       1       2       0         KING STREET       252       196       166         KING'S SQUARE       37       28       29         KING'S STAITH       84       50       21         KINGS STAITH UPPER       41       81       95         KITCHENER STREET       7       3       4         KNAVESMIRE CRESCENT       17       6       8         KNAVESMIRE ROAD       1       0       1         KYME STREET       17       22       18         LABURNUM GARTH       0       0       1         LADY PECKETT'S YARD       0       0       1         LAMEL STREET       0       2       3         LANG AVENUE       1       0       1         LANSDOWNE TERRACE       22       17       18				
KILBURN ROAD       1       2       0         KING STREET       252       196       166         KING'S SQUARE       37       28       29         KING'S STAITH       84       50       21         KINGS STAITH UPPER       41       81       95         KITCHENER STREET       7       3       4         KNAVESMIRE CRESCENT       17       6       8         KNAVESMIRE ROAD       1       0       1         KYME STREET       17       22       18         LABURNUM GARTH       0       0       1         LADY PECKETT'S YARD       0       0       1         LAMEL STREET       0       2       3         LANG AVENUE       1       0       1         LANSDOWNE TERRACE       22       17       18				
KING STREET       252       196       166         KING'S SQUARE       37       28       29         KING'S STAITH       84       50       21         KINGS STAITH UPPER       41       81       95         KITCHENER STREET       7       3       4         KNAVESMIRE CRESCENT       17       6       8         KNAVESMIRE ROAD       1       0       1         KYME STREET       17       22       18         LABURNUM GARTH       0       0       1         LADY PECKETT'S YARD       0       0       1         LAMEL STREET       0       2       3         LANG AVENUE       1       0       1         LANSDOWNE TERRACE       22       17       18				
KING'S SQUARE       37       28       29         KING'S STAITH       84       50       21         KINGS STAITH UPPER       41       81       95         KITCHENER STREET       7       3       4         KNAVESMIRE CRESCENT       17       6       8         KNAVESMIRE ROAD       1       0       1         KYME STREET       17       22       18         LABURNUM GARTH       0       0       1         LADY PECKETT'S YARD       0       0       1         LAMEL STREET       0       2       3         LANG AVENUE       1       0       1         LANSDOWNE TERRACE       22       17       18		•		
KING'S STAITH       84       50       21         KINGS STAITH UPPER       41       81       95         KITCHENER STREET       7       3       4         KNAVESMIRE CRESCENT       17       6       8         KNAVESMIRE ROAD       1       0       1         KYME STREET       17       22       18         LABURNUM GARTH       0       0       1         LADY PECKETT'S YARD       0       0       1         LAMEL STREET       0       2       3         LANG AVENUE       1       0       1         LANSDOWNE TERRACE       22       17       18				
KINGS STAITH UPPER       41       81       95         KITCHENER STREET       7       3       4         KNAVESMIRE CRESCENT       17       6       8         KNAVESMIRE ROAD       1       0       1         KYME STREET       17       22       18         LABURNUM GARTH       0       0       1         LADY PECKETT'S YARD       0       0       1         LAMEL STREET       0       2       3         LANG AVENUE       1       0       1         LANSDOWNE TERRACE       22       17       18		_		
KITCHENER STREET       7       3       4         KNAVESMIRE CRESCENT       17       6       8         KNAVESMIRE ROAD       1       0       1         KYME STREET       17       22       18         LABURNUM GARTH       0       0       1         LADY PECKETT'S YARD       0       0       1         LAMEL STREET       0       2       3         LANG AVENUE       1       0       1         LANSDOWNE TERRACE       22       17       18				
KNAVESMIRE CRESCENT       17       6       8         KNAVESMIRE ROAD       1       0       1         KYME STREET       17       22       18         LABURNUM GARTH       0       0       1         LADY PECKETT'S YARD       0       0       1         LAMEL STREET       0       2       3         LANG AVENUE       1       0       1         LANSDOWNE TERRACE       22       17       18				
KNAVESMIRE ROAD       1       0       1         KYME STREET       17       22       18         LABURNUM GARTH       0       0       1         LADY PECKETT'S YARD       0       0       1         LAMEL STREET       0       2       3         LANG AVENUE       1       0       1         LANSDOWNE TERRACE       22       17       18				-
KYME STREET       17       22       18         LABURNUM GARTH       0       0       1         LADY PECKETT'S YARD       0       0       1         LAMEL STREET       0       2       3         LANG AVENUE       1       0       1         LANSDOWNE TERRACE       22       17       18				
LABURNUM GARTH       0       0       1         LADY PECKETT'S YARD       0       0       1         LAMEL STREET       0       2       3         LANG AVENUE       1       0       1         LANSDOWNE TERRACE       22       17       18				-
LADY PECKETT'S YARD       0       0       1         LAMEL STREET       0       2       3         LANG AVENUE       1       0       1         LANSDOWNE TERRACE       22       17       18				
LAMEL STREET       0       2       3         LANG AVENUE       1       0       1         LANSDOWNE TERRACE       22       17       18				
LANG AVENUE         1         0         1           LANSDOWNE TERRACE         22         17         18				
LANSDOWNE TERRACE 22 17 18				
		•		•
LAVENDER GROVE 1 5 1		22		
,		-		1
LAWRENCE STREET 35 23 19	LAWRENCE STREET	35	23	19
LAYERTHORPE 10 5 4	LAYERTHORPE	10	5	4
LEAD MILL LANE 142 157 111	LEAD MILL LANE	142	157	111
LEAKE STREET 6 6 0	LEAKE STREET	6	6	0
LEEMAN ROAD 3 1 8	LEEMAN ROAD	3	1	8
LENDAL 206 119 137	LENDAL	206	119	137
	LENDAL HILL			

	2005 - 06	2006 - 07	2007 - 08
LEVISHAM STREET	1	1	0
LIBRARY SQUARE	148	100	103
LINCOLN STREET	9	3	0
LINDLEY STREET	5	6	9
LINDSEY AVENUE	0	0	1
LINTON STREET	0	1	1
LITTLE HALLFIELD ROAD	0	0	3
LITTLE STONEGATE	46	54	46
LOCKWOOD STREET	14	27	16
LOCKWOOD STREET/WAVERLEY STREET LINK ROAD	1	0	0
LONG CLOSE LANE	14	15	23
LONGFIELD TERRACE	4	10	3
LONGFIELD TERRACE LORD MAYORS WALK	-		-
	208	224	184
LORNE STREET	0	0	1
LOVELL STREET	1	1	2
LOW OUSEGATE	11	13	13
LOW PETERGATE	25	46	40
LOW POPPLETON LANE	9	7	0
LOWER DARNBOROUGH STREET	12	6	17
LOWER EBOR STREET	4	7	14
LOWER FRIARGATE	145	122	108
LOWER PRIORY STREET	39	65	44
LOWTHER COURT	0	0	1
LOWTHER STREET	102	74	80
LOWTHER STREET - SERVICE ROAD	0	1	3
LOWTHER TERRACE	49	23	32
LOWTHER TERRACE SERVICE ROAD	0	2	1
MAIN STREET-FULFORD	1	0	0
MAIN STREET-HESLINGTON	132	62	25
MALTON ROAD SERVICE RD	29	24	9
MALTON ROAD-HEWORTH	4	0	1
MANOR DRIVE	0	1	0
MANOR DRIVE SOUTH	11	1	0
MANSFIELD STREET	13	1	8
MAPLEHURST AVENUE	0	0	1
MARCH STREET	18	15	12
MARGARET STREET	66	49	34
MARKET STREET	19	34	22
MARKHAM CRESCENT	17	22	21
MARKHAM STREET	40	48	26
MARLBOROUGH GROVE	20	20	21
MARYGATE	234	282	159
MARYGATE LANE	1	1	15
MAYFIELD GROVE	1	0	0
MEADOWBECK CLOSE-OSBALDWICK	0	0	2
MELBOURNE STREET	41	24	43
MELROSEGATE	3	1	1
MERCHANTGATE	2	2	2
MICKLEGATE	366	269	225
MILL LANE	5	209	4
MILL STREET	4	3	2
WILL STREET	4	<sub>L</sub> ა	

	2005 - 06	2006 - 07	2007 - 08
MILLFIELD AVENUE	2	2	0
MILLFIELD LANE	1	1	0
MILLFIELD ROAD	13	22	38
MILNER STREET	16	3	1
MILTON STREET	8	5	6
MINSTER YARD	0	2	8
MOATSIDE COURT	28	13	14
MONKGATE			
MONKGATE MONKGATE CLOISTERS	131	155	184
	6	18	16
MONKS CROSS DRIVE-HUNTINGTON	0	0	2
MONKS CROSS LINK ROAD-HUNTINGTON	1	0	4
MONTAGUE STREET	2	2	2
MOSS STREET	71	86	76
MOUNT EPHRAIM	16	5	2
MOUNT VALE	0	0	1
MURRAY STREET	5	5	9
MURROUGH WILSON PLACE	8	10	7
MURTON LANE-MURTON	52	36	28
MUSEUM STREET	3	5	4
NAVIGATION ROAD	31	45	43
NELSON STREET	26	34	10
NELSON'S LANE	2	0	0
NESSGATE	1	1	0
NEVILLE STREET	23	36	26
NEVILLE TERRACE	14	11	40
NEW STREET	20	17	8
NEW WALK TERRACE	14	19	12
NEWBOROUGH STREET	8	20	15
NEWBY TERRACE	4	1	1
NEWTON TERRACE	11	7	16
NICHOLAS GARDENS	1	2	1
NICHOLAS STREET	7	3	2
NORFOLK STREET	25	14	8
NORMAN STREET	1	2	0
NORTH PARADE	57	25	29
NORTH STREET	690	583	499
NORTH STREET ACCESS ROAD	11	17	5
NUNMILL STREET	93	50	35
NUNNERY LANE	15	2	4
		7	-
NUNTHORPE AVENUE	10		36
NUNTHORPE GROVE	0	2	1
NUNTHORPE ROAD	75	62	76
OAK RISE	1	4	1
OAK STREET	0	0	2
OAK TREE LANE-HAXBY	1	0	0
OAKVILLE STREET	4	0	1
OGLEFORTH	2	0	9
OXFORD STREET	0	0	2
PALMER LANE	56	65	48
PARAGON STREET	4	0	2
PARK CRESCENT	15	23	13

	2005 - 06	2006 - 07	2007 - 08
PARK GROVE	31	41	39
PARK LANE	4	6	6
PARK STREET	28	44	59
PARLIAMENT STREET	99	114	104
PASTON WALK	0	1	0
PAVEMENT	28	30	18
PEAR TREE COURT	0	3	1
PEASHOLME GREEN	15	21	17
PECKITT STREET	59	42	37
PEMBROKE STREET	0	2	4
PENLEYS GROVE STREET	39	17	34
PERCY STREET	0	0	2
PERCY'S LANE	34	25	16
PETER LANE	+		22
	8	11	
PETERSWAY	5	7	2
PHILADELPHIA TERRACE	0	0	3
PICCADILLY	585	416	385
PILGRIM STREET	2	2	1
POPLAR STREET	8	7	7
POPPLETON ROAD	10	9	9
PORTLAND STREET	70	56	68
POSTERN CLOSE	6	18	18
PRECENTOR'S COURT	10	10	5
PRICE STREET	0	1	0
PRICES LANE	4	3	2
PRIORY STREET	72	73	106
PROSPECT TERRACE-BISHOPHILL	32	12	20
QUEEN ANNES ROAD	74	59	83
QUEEN STREET	3	6	0
QUEEN STREET SLIP ROAD	32	34	19
QUEEN VICTORIA STREET	6	7	25
QUEENS STAITH	389	285	203
QUEENS STAITH ROAD	40	27	28
RACE COURSE ROAD	3	0	0
RAILWAY TERRACE	4	2	3
RAILWAY VIEW	2	0	0
RAMSAY CLOSE	3	1	4
RATCLIFFE STREET	0	0	2
RAWDON AVE	1	0	0
REDENESS STREET	6	4	3
REGENT STREET	12	5	15
RICHARDSON STREET	14	6	6
RICHMOND STREET	0	2	0
RICHMOND STREET CUL DE SAC	1	0	0
RIVER STREET	7	5	9
ROSE STREET	20	88	84
ROSEBERRY STREET	0	1	2
ROSEDALE STREET	5	3	8
ROSEMARY COURT	12	19	14
ROSEMARY PLACE	8	8	12

ROUGIER STREET  ROYAL CHASE  RO		2005 - 06	2006 - 07	2007 - 08
ROYAL CHASE  RUBY STREET  0 2 1  RUSSELL STREET  63 39 33  SALISBURY TERRACE  5 3 4  SANDACRE COURT  0 1 0  SANDRINGHAM STREET  28 20 21  SCAIFE GARDENS  3 2 0  SCAIFE STREET  10 13 14  SCARBOROUGH TERRACE  11 13 14  SCARBOROUGH TERRACE  11 13 14  SCARCROFT HILL  25 27 34  SCARCROFT HILL  25 27 34  SCARCROFT HOAD  3 102 140  SCHOOL LANE-FULFORD  0 0 1  SCHOOL LANE-HESLINGTON  11 0 1  SCHOOL STREET  71 35 43  SECOND AVENUE  5 SECOND AVENUE  1 3 0  SEVERUS STREET  1 6 4 3  SHAWS TERRACE  4 11 5  SHIPTON STREET  0 6 8  SHIPTON STREET  0 6 6  SHIPTON STREET  1 0 0  SIM BALK LANE-BISHOPTHORPE  1 0 0  SIM SALL SANE-BISHOPTHORPE  1 0 0  SIM SANE	BOUGIER STREET			
RUBY STREET  RUSSELL STREET  RUSSELL STREET  63 39 33  SALISBURY TERRACE  5 3 4  SANDACRE COURT  0 1 0  SANDRINGHAM STREET  28 20 21  SCAIFE GARDENS  3 2 0  SCAIFE STREET  10 13 14  SCARBOROUGH TERRACE  11 13 14  SCARGROFT HILL  25 27 34  SCARGROFT HANE  SCARGROFT HANE  4 1 2  SCARGROFT HANE  SCARGROFT ROAD  SCHOOL LANE-FULFORD  O 0 1  SCHOOL LANE-BISINGTON  SCHOOL LANE-BISINGTON  SCHOOL STREET  71 35 43  SECOND AVENUE  SELDON ROAD  SELDON ROAD  15 13  SEVERUS AVENUE  1 3 0  SEVERUS AVENUE  1 1 3 0  SEVERUS AVENUE  1 1 3 0  SEVERUS STREET  16 4 3  SHAW'S TERRACE  4 11 5  SHIPPION STREET  0 6 8  SHIPPION STREET  0 6 6  SHIBMALK LANE-BISHOPTHORPE  1 1 0 0  SIWARD STREET  39 20 15  SKILL STREET  30 16  SKILL STREET  30 16  SKILL STREET  30 16		-	_	
RUSSELL STREET  \$ALISBURY TERRACE  \$5 3 4  \$ANDAGRE COURT  0 1 0  \$ANDAGRE COURT  0 1 1  \$ANDAGRE COURT  1 0 1 1  \$ANDAGRE COURT  28 20 21  \$CAIFE GARDENS  3 2 0  \$CAIFE STREET  1 10 13 14  \$CARRADROUGH TERRACE  11 13 14  \$CARRADROUGH TERRACE  11 13 14  \$CARRADROFT LANE  \$CARCROFT LANE  \$CARCROFT LANE  \$CARCROFT HOLD  \$CHOOL LANE-HESLINGTON  \$CHOOL LANE-HESLINGTON  \$CHOOL LANE-HESLINGTON  \$COTT STREET  \$T1 35 43  \$COND AVENUE  \$COND AVENUE  \$CEVENUS STREET  \$1 3 0  \$EVERUS STREET  \$1 1 0 0 6  \$1 1 5  \$IMBALK LANE-BISHOPTHORPE  \$1 0 0 6  \$1 1 0 0  \$IMBALK LANE-BISHOPTHORPE  \$1 0 0 6  \$2 7 0  \$MALES STREET  \$3 9 20 15  \$COUTH BANK AVENUE  \$2 7 0  \$MALES STREET  \$3 9 20  \$1 5  \$COUTH BANK AVENUE  \$3 1 1  \$1 1 5  \$PENCEATE  \$3 1 2 1  \$PENCEATE  \$3 1 2 1  \$PENCEATE  \$4 4 11  \$5 5  \$1 1 3  \$5 2 7  \$5				
SALISBURY TERRACE  SANDACRE COURT  0 1 0  SANDRINGHAM STREET  28 20 21  SCAIFE GARDENS  3 2 0  SCAIFE STREET  10 13 14  SCARCROUGH TERRACE  11 13 14  SCARCROFT HILL  25 27 34  SCARCROFT LANE  SCARCROFT LANE  4 1 2  SCARCROFT ROAD  108 1002 140  SCHOOL LANE-FULFORD  0 0 1  SCHOOL LANE-FULFORD  0 0 1  SCHOOL LANE-HESLINGTON  11 0 1  SCHOOL STREET  71 35 43  SECOND AVENUE  5 7 9  SCOTT STREET  71 35 43  SECOND AVENUE  1 3 0  SEVERUS AVENUE  1 3 0  SEVERUS AVENUE  1 3 0  SEVERUS STREET  16 4 3  SHAWYS TERRACE  4 11 5  SHIPTON STREET  0 6 8  SIM BALK LANE-BISHOPTHORPE  1 0 0  SIWARD STREET  0 6 8  SIM SMALK LANE-BISHOPTHORPE  1 0 0  SIMARD STREET  0 6 4  SKELDERGATE  SLINGSBY GROVE  2 7 0  SMALE STREET  39 20  15  SOUTH BANK AVENUE  7 7 6  SOUTH BANK AVENUE  7 7 6  SOUTH BANK AVENUE  7 7 7  6  SOUTH BANK AVENUE  8 7 9  SPEN LANE  SPENCER STREET  9 10 0  3 0  SPECULATION STREET  9 11 0  9 116 23  SPECULATION STREET  9 20 29  30  STEDNINGFIELD AVENUE  4 0  4 11  5 10 0  ST LANDREW BALC  1 1 0  0 3  ST GERORE'S PLACE  5 JANDREW BALC  8 7  ST JOHN STREET  8 4 79  80  ST JOHN STREET  8 5 JOHN STREET  8 5 JOHN STREET  8 6 7  8 7  ST JOHN STREET  8 9  ST JOHN STREET  8 9  ST JOHN STREET  8 1 1  8 1 1  8				<u> </u>
SANDACRE COURT  SANDRINGHAM STREET  28 20 21  SCAIFE ARDENS  3 2 0  SCAIFE STREET  10 13 14  SCARBOROUGH TERRACE  11 13 14  SCARBOROUGH TERRACE  11 13 14  SCARROFT HILL  25 27 34  SCARCROFT HILL  25 27 34  SCARCROFT HANE  3 102 140  SCHOOL LANE-FULFORD  0 0 0 1  SCHOOL LANE-HESLINGTON  111 0 1  SCHOOL STREET  25 7 9  SCOTT STREET  17 1 35 43  SECOND AVENUE  3 2 SELDON ROAD  5 SEVERUS AVENUE  1 3 0  SEVERUS AVENUE  1 1 3 0  SEVERUS STREET  16 4 3  SHAW'S TERRACE  4 111 5  SIM BALK LANE-BISHOPTHORPE  1 0 0 6 8  SIM BALK LANE-BISHOPTHORPE  1 0 0 6 4  SKELDERGATE  39 15  SIM SIM STREET  5 0 6 4  SKELDERGATE  39 20 15  SOUTH BANK AVENUE  7 7 6 6  SOUTH BANK AVENUE  7 7 6 6  SOUTH BANK AVENUE  3 3 2 1  SPENCUS STREET  3 4 0 4 0 4  SPENCUS STREET  3 5 16 11  SLINGSBY GROVE  2 7 0  SOUTH BANK AVENUE  3 9 15  SOUTH BANK AVENUE  3 9 20 15  SOUTH BANK AVENUE  3 9 20 15  SOUTH BANK AVENUE  4 0 4  SPENCUS STREET  39 20 15  SOUTH BANK AVENUE  7 7 6 6  2 9 30  SPECULATION STREET  39 20 15  SOUTH BANK AVENUE  4 0 4  SPENCUS STREET  5 0 6 4  SKELDERGATE  3 3 2 1  SPENCUS STREET  3 9 20  15  SOUTH BANK AVENUE  7 7 6 6  2 99 30  SPEN LANE  SPENCER STREET  39 20 15  SOUTH BANK AVENUE  4 0 4  SPURRIERGATE  5 SOUTH BANK AVENUE  4 0 4  SPURRIERGATE  5 SPENCER STREET  5 SPENCER STREET  5 SPENCER STREET  5 SOUTH BANK AVENUE  7 7 7 6  2 SPENCER STREET  5 SOUTH BANK AVENUE  5 SPENCER STR				
SANDRINGHAM STREET         28         20         21           SCAIFE GARDENS         3         2         0           SCAIFE STREET         10         13         14           SCARBOROUGH TERRACE         11         13         14           SCARCROFT HILL         25         27         34           SCARCROFT HOAD         4         1         2           SCARCROFT ROAD         108         102         140           SCHOOL LANE-FULFORD         0         0         1           SCOTT STREET         25         7         9           SCOTT STREET         25         7         9           SCOTH STREET         1         3         0           SEVERUS AVENUE <td></td> <td></td> <td></td> <td>-</td>				-
SCAIFE GARDENS         3         2         0           SCAIFE STREET         10         13         14           SCARBONOUGH TERRACE         11         13         14           SCARCROFT HILL         25         27         34           SCARCROFT LANE         4         1         2           SCARCROFT ROAD         108         102         140           SCHOOL LANE-HULFORD         0         0         1           SCHOOL LANE-HESLINGTON         111         0         1           SCHOOL STREET         25         7         9           SCOTT STREET         25         7         9           SCOTT STREET         11         3         2           SELDDN ROAD         9         15         13           SEVERUS AVENUE         1         3         0           SEVERUS STREET         16         4         3           SHAW'S TERRACE         4         11         5           SHIPTON STREET         0         6         8           SIMBALK LANE-BISHOPTHORPE         1         0         0           SIMARD STREET         35         16         11           SILINGSBY GROVE			-	
SCAIFE STREET       10       13       14         SCARBOROUGH TERRACE       11       13       14         SCARROFT HILL       25       27       34         SCARCROFT LANE       4       1       2         SCARCROFT ROAD       108       102       140         SCHOOL LANE-FULFORD       0       0       1         SCHOOL STREET       25       7       9         SCOTT STREET       25       7       9         SCOTT STREET       71       35       43         SECOND AVENUE       0       3       2         SELDON ROAD       9       15       13         SEVERUS AVENUE       1       3       0         SEVERUS STREET       16       4       3         SHAW'S TERRACE       4       11       5         SHIPTON STREET       0       6       8         SIM BALK LANE-BISHOPTHORPE       1       0       0         SIM BALK LANE-BISHOPTHORPE       1       0       0         SIM SALE STREET       35       16       11         SKELDERGATE       35       16       11         SKELDERGATE       35       16       1				<del> </del>
SCARBOROUGH TERRACE         11         13         14           SCARCROFT HILL         25         27         34           SCARCROFT LANE         4         1         2           SCARCROFT ROAD         108         102         140           SCHOOL LANE-FULFORD         0         0         1           SCHOOL LANE-HESLINGTON         11         0         1           SCHOOL STREET         25         7         9           SCOTT STREET         71         35         43           SECOND AVENUE         0         3         2           SELDON ROAD         9         15         13           SEVERUS AVENUE         1         3         0           SEVERUS STREET         16         4         3           SHAW'S TERRACE         4         11         5           SHIPTON STREET         0         6         8           SIM BALK LANE-BISHOPTHORPE         1         0         0           SIM PASSER         9         15         1           SIMPON STREET         35         16         11           SIMBALK LANE-BISHOPTHORPE         1         0         0           SIMPON STREET				
SCARCROFT HILL         25         27         34           SCARCROFT LANE         4         1         2           SCARCROFT ROAD         108         102         140           SCHOOL LANE-FULFORD         0         0         1           SCHOOL LANE-HESLINGTON         11         0         1           SCHOOL STREET         25         7         9           SCOTT STREET         71         35         43           SECOND AVENUE         0         3         2           SELDON GOAD         9         15         13           SEVERUS AVENUE         1         3         0           SEVERUS STREET         16         4         3           SHAW'S TERRACE         4         11         5           SHIPTON STREET         0         6         8           SIM BALK LANE-BISHOPTHORPE         1         0         0           SIWARD STREET         0         6         4           SKELDERGATE         35         16         11           SILINGSBY GROVE         2         7         0           SMALES STREET         39         20         15           SOUTH BANK AVENUE         7				
SCARCROFT LANE         4         1         2           SCARCROFT ROAD         108         102         140           SCHOOL LANE-FULFORD         0         0         1           SCHOOL LANE-HESLINGTON         11         0         1           SCHOOL STREET         25         7         9           SCOTT STREET         71         35         43           SECOND AVENUE         0         3         2           SELDON ROAD         9         15         13           SEVERUS AVENUE         1         3         0           SEVERUS STREET         16         4         3           SHAW'S TERRACE         4         11         5           SHIPTON STREET         0         6         8           SIM BALK LANE-BISHOPTHORPE         1         0         0           SIMARD STREET         0         6         4           SKELDERGATE         35         16         11           SLINGSBY GROVE         2         7         0           SMALES STREET         39         20         15           SOUTH BANK AVENUE         7         7         6           SOUTH BANK AVENUE         7				
SCARCROFT ROAD         108         102         140           SCHOOL LANE-FULFORD         0         0         1           SCHOOL STREET         25         7         9           SCOTT STREET         71         35         43           SECOND AVENUE         0         3         2           SELDON ROAD         9         15         13           SEVERUS AVENUE         1         3         0           SEVERUS STREET         16         4         3           SHAW'S TERRACE         4         11         5           SHIPTON STREET         0         6         8           SIM BALK LANE-BISHOPTHORPE         1         0         0           SIM STREET         0         6         4           SKELDERGATE         35         16         11           SIM SALK LANE-BISHOPTHORPE         1         0         0           SIM SALK LANE-BISHOPTHORPE         1         0         6           SIM SALK LANE-BISHOPTHORPE         1         0         6           SIM SALK LANE-BISHOPTHORPE         1         0         0           SIM SALK LANE-BISHOPTHORPE         1         0         6 <td< td=""><td></td><td></td><td></td><td></td></td<>				
SCHOOL LANE-FULFORD         0         0         1           SCHOOL LANE-HESLINGTON         11         0         1           SCHOOL STREET         25         7         9           SCOTT STREET         71         35         43           SECOND AVENUE         0         3         2           SELDON ROAD         9         15         13           SEVERUS STREET         16         4         3           SHAW'S TERRACE         4         11         5           SHIPTON STREET         0         6         8           SIM BALK LANE-BISHOPTHORPE         1         0         6         8           SIMPARD STREET         0         6         4         11         5           SKELDERGATE         35         16         11         11         0         0         6         4         11         0         0         6         4         11         5         11         0         0         6         4         11         0         0         6         4         11         0         0         6         4         11         1         0         0         1         1         0         0		-		
SCHOOL LANE-HESLINGTON         11         0         1           SCHOOL STREET         25         7         9           SCOTT STREET         71         35         43           SECOND AVENUE         0         3         2           SELDON ROAD         9         15         13           SEVERUS AVENUE         1         3         0           SEVERUS STREET         16         4         3           SHAW'S TERRACE         4         11         5           SHIPTON STREET         0         6         8           SIM BALK LANE-BISHOPTHORPE         1         0         0           SIMARD STREET         0         6         4           SIMARD STREET         35         16         11           SINGSBY GROVE         2         7         0           SMALES STREET         39         20         15           SOUTH BANK AVENUE         7         7         6           SOUTH BANK AVENUE         7         7         6           SPECULATION STREET         20         29         30           SPECULATION STREET         20         29         30           SPEN LANE         3				
SCHOOL STREET         25         7         9           SCOTT STREET         71         35         43           SECOND AVENUE         0         3         2           SELDON ROAD         9         15         13           SEVERUS STREET         16         4         3           SHAW'S TERRACE         4         11         5           SHIPTON STREET         0         6         8           SIM BALK LANE-BISHOPTHORPE         1         0         0           SIWARD STREET         0         6         4           SIM SALK LANE-BISHOPTHORPE         1         0         0           SIWARD STREET         0         6         4           SIM SALK LANE-BISHOPTHORPE         1         0         0           SIWARD STREET         0         6         4           SIM SALK LANE-BISHOPTHORPE         1         0         0           SIMARD STREET         0         6         4           SKELDERGATE         35         16         11           SILINGSBY GROVE         2         7         0           SMALES STREET         39         20         15           SOUTH BANK AVENUE				
SCOTT STREET       71       35       43         SECOND AVENUE       0       3       2         SELDON ROAD       9       15       13         SEVERUS AVENUE       1       3       0         SEVERUS STREET       16       4       3         SHAW'S TERRACE       4       11       5         SHIPTON STREET       0       6       8         SIM BALK LANE-BISHOPTHORPE       1       0       0         SIWARD STREET       0       6       4         SIWARD STREET       0       6       4         SIWARD STREET       35       16       11         SLINGSBY GROVE       2       7       0         SMALES STREET       39       20       15         SOUTH BANK AVENUE       7       6       6         SOUTH BANK AVENUE       7       7       6         SOUTH BANK AVENUE       7       7       6         SPECULATION STREET       20       29       30         SPEN LANE       3       2       1         SPEN LANE       3       2       1         SPEN LANE       3       2       1 <td< td=""><td></td><td></td><td></td><td></td></td<>				
SECOND AVENUE         0         3         2           SELDON ROAD         9         15         13           SEVERUS STREET         1         3         0           SEVERUS STREET         16         4         3           SHAW'S TERRACE         4         11         5           SHIPTON STREET         0         6         8           SIM BALK LANE-BISHOPTHORPE         1         0         0           SIM BALK LANE-BISHOPTHORPE         1         0         6           SIM BALK LANE-BISHOPTHORPE         1         0         6           SIM BALK LANE-BISHOPTHORPE         1         0         0           SIM BALK LANE-BISHOPTHORPE         1         0         1           SOUTH LAND         35         16         11           SOLTHEAN         39         20         15			-	
SELDON ROAD         9         15         13           SEVERUS AVENUE         1         3         0           SEVERUS STREET         16         4         3           SHAW'S TERRACE         4         11         5           SHIPTON STREET         0         6         8           SIM BALK LANE-BISHOPTHORPE         1         0         0           SIWARD STREET         0         6         4           SKELDERGATE         35         16         11           SKLINGSBY GROVE         2         7         0           SMALES STREET         39         20         15           SOUTH BANK AVENUE         7         7         6           SOUTH BANK AVENUE         7         7         6           SOUTH LANDS ROAD         99         116         23           SPECULATION STREET         20         29         30           SPEN LANE         3         2         1           SPENCER STREET         7         6         2           SPENINGFIELD AVENUE         4         0         4           SPURRIERGATE         31         20         21           ST ANDREW PLACE         1				
SEVERUS AVENUE         1         3         0           SEVERUS STREET         16         4         3           SHAW'S TERRACE         4         11         5           SHIPTON STREET         0         6         8           SIM BALK LANE-BISHOPTHORPE         1         0         0           SIWARD STREET         0         6         4           SKELDERGATE         35         16         11           SLINGSBY GROVE         2         7         0           SMALES STREET         39         20         15           SOUTH BANK AVENUE         7         7         6           SOUTH BANK AVENUE         7         7         6           SOUTH BANK AVENUE         39         30         13           SOUTH BANK AVENUE         7         7         6           SPECULATION STREET         20         29         30           SPECULATION STREET         2         2         9         30           SPECULATI				
SEVERUS STREET       16       4       3         SHAW'S TERRACE       4       11       5         SHIPTON STREET       0       6       8         SIM BALK LANE-BISHOPTHORPE       1       0       0         SIWARD STREET       0       6       4         SKELDERGATE       35       16       11         SLINGSBY GROVE       2       7       0         SMALES STREET       39       20       15         SOUTH BANK AVENUE       7       7       6         SOUTH ESPLANADE       39       30       13         SOUTH LANDS ROAD       99       116       23         SPECULATION STREET       20       29       30         SPEN LANE       3       2       1         SPENIGER STREET       7       6       2         SPRINGFIELD AVENUE       4       0       4         SPURRIERGATE       31       20       21         ST ANDREW PLACE       1       6       1         ST ANDREW PLACE       1       6       1         ST BENEDICT ROAD       167       58       79         ST CLEMENT'S GROVE       4       8       8 </td <td></td> <td></td> <td></td> <td></td>				
SHAW'S TERRACE       4       11       5         SHIPTON STREET       0       6       8         SIM BALK LANE-BISHOPTHORPE       1       0       0         SIWARD STREET       0       6       4         SKELDERGATE       35       16       11         SLINGSBY GROVE       2       7       0         SMALES STREET       39       20       15         SOUTH BANK AVENUE       7       7       6         SOUTH BANK AVENUE       7       7       6         SOUTH LANDS ROAD       99       116       23         SPECULATION STREET       20       29       30         SPEN LANE       3       2       1         SPEN LANE       3       2       1         SPEN LANE       3       2       1         SPEN CER STREET       7       6       2         SPRINGFIELD AVENUE       4       0       4         SPURRIERGATE       31       20       21         ST ANDREW PLACE       1       6       1         ST ANDREW GATE       33       38       36         ST BENEDICT ROAD       167       58       79		•		
SHIPTON STREET       0       6       8         SIM BALK LANE-BISHOPTHORPE       1       0       0         SIWARD STREET       0       6       4         SKELDERGATE       35       16       11         SLINGSBY GROVE       2       7       0         SMALES STREET       39       20       15         SOUTH BANK AVENUE       7       7       6         SOUTH ESPLANADE       39       30       13         SOUTH LANDS ROAD       99       116       23         SPECULATION STREET       20       29       30         SPEN LANE       3       2       1         SPENCER STREET       7       6       2         SPRINGFIELD AVENUE       4       0       4         SPURRIERGATE       31       20       21         ST ANDREW PLACE       1       6       1         ST ANDREWGATE       33       38       36         ST BENEDICT ROAD       167       58       79         ST CLEMENT'S GROVE       4       8       8         ST DENY'S ROAD       60       35       30         ST HELEN'S ROAD       1       0       0			-	
SIM BALK LANE-BISHOPTHORPE       1       0       0         SIWARD STREET       0       6       4         SKELDERGATE       35       16       11         SLINGSBY GROVE       2       7       0         SMALES STREET       39       20       15         SOUTH BANK AVENUE       7       7       6         SOUTH ESPLANADE       39       30       13         SOUTH ESPLANADE       39       30       13         SOUTHLANDS ROAD       99       116       23         SPECULATION STREET       20       29       30         SPEN LANE       3       2       1         SPENCER STREET       7       6       2         SPRINGFIELD AVENUE       4       0       4         SPURRIERGATE       31       20       21         ST ANDREW PLACE       1       6       1         ST ANDREW PLACE       1       6       1         ST BENEDICT ROAD       167       58       79         ST CLEMENT'S GROVE       4       8       8         ST DENY'S ROAD       60       35       30         ST HELEN'S ROAD       1       0 <td< td=""><td></td><td>-</td><td></td><td></td></td<>		-		
SIWARD STREET       0       6       4         SKELDERGATE       35       16       11         SLINGSBY GROVE       2       7       0         SMALES STREET       39       20       15         SOUTH BANK AVENUE       7       7       6         SOUTH ESPLANADE       39       30       13         SOUTHLANDS ROAD       99       116       23         SPECULATION STREET       20       29       30         SPEN LANE       3       2       1         SPENCER STREET       7       6       2         SPRINGFIELD AVENUE       4       0       4         SPURRIERGATE       31       20       21         ST ANDREW PLACE       1       6       1         ST ANDREWGATE       33       38       36         ST BENEDICT ROAD       167       58       79         ST CLEMENT'S GROVE       4       8       8         ST DENY'S ROAD       60       35       30         ST GEORGE'S PLACE       0       7       7         ST HELEN'S ROAD       1       0       0         ST JAMES MOUNT       0       3       0				
SKELDERGATE       35       16       11         SLINGSBY GROVE       2       7       0         SMALES STREET       39       20       15         SOUTH BANK AVENUE       7       7       6         SOUTH ESPLANADE       39       30       13         SOUTHLANDS ROAD       99       116       23         SPECULATION STREET       20       29       30         SPEN LANE       3       2       1         SPENCER STREET       7       6       2         SPRINGFIELD AVENUE       4       0       4         SPURRIERGATE       31       20       21         ST ANDREW PLACE       1       6       1         ST ANDREWGATE       33       38       36         ST BENEDICT ROAD       167       58       79         ST CLEMENT'S GROVE       4       8       8         ST DENY'S ROAD       60       35       30         ST GEORGE'S PLACE       0       7       7         ST HELEN'S SQUARE       14       33       12         ST JAMES MOUNT       0       3       0         ST JOHN STREET       84       79       80<				
SLINGSBY GROVE       2       7       0         SMALES STREET       39       20       15         SOUTH BANK AVENUE       7       7       6         SOUTH ESPLANADE       39       30       13         SOUTHLANDS ROAD       99       116       23         SPECULATION STREET       20       29       30         SPEN LANE       3       2       1         SPENCER STREET       7       6       2         SPRINGFIELD AVENUE       4       0       4         SPURRIERGATE       31       20       21         ST ANDREW PLACE       1       6       1         ST ANDREWGATE       33       38       36         ST BENEDICT ROAD       167       58       79         ST CLEMENT'S GROVE       4       8       8         ST DENY'S ROAD       60       35       30         ST GEORGE'S PLACE       0       7       7         ST HELEN'S ROAD       1       0       0         ST JAMES MOUNT       0       3       0         ST JAMES MOUNT       0       3       0         ST JOHN STREET       84       79       80				
SMALES STREET       39       20       15         SOUTH BANK AVENUE       7       7       6         SOUTH ESPLANADE       39       30       13         SOUTHLANDS ROAD       99       116       23         SPECULATION STREET       20       29       30         SPEN LANE       3       2       1         SPENCER STREET       7       6       2         SPRINGFIELD AVENUE       4       0       4         SPURRIERGATE       31       20       21         ST ANDREW PLACE       1       6       1         ST ANDREW PLACE       1       6       1         ST ANDREWGATE       33       38       36         ST BENEDICT ROAD       167       58       79         ST CLEMENT'S GROVE       4       8       8         ST DENY'S ROAD       60       35       30         ST GEORGE'S PLACE       0       7       7         ST HELEN'S ROAD       1       0       0         ST JAMES MOUNT       0       3       0         ST JOHN STREET       84       79       80         ST JOHN'S CRESCENT       15       10				
SOUTH BANK AVENUE       7       7       6         SOUTH ESPLANADE       39       30       13         SOUTHLANDS ROAD       99       116       23         SPECULATION STREET       20       29       30         SPEN LANE       3       2       1         SPENCER STREET       7       6       2         SPRINGFIELD AVENUE       4       0       4         SPURRIERGATE       31       20       21         ST ANDREW PLACE       1       6       1         ST ANDREWGATE       33       38       36         ST BENEDICT ROAD       167       58       79         ST CLEMENT'S GROVE       4       8       8         ST DENY'S ROAD       60       35       30         ST GEORGE'S PLACE       0       7       7         ST HELEN'S ROAD       1       0       0         ST JAMES MOUNT       0       3       0         ST JOHN STREET       84       79       80         ST JOHN STREET BACK LANE       0       0       3         ST JOHN'S CRESCENT       15       10       5         ST LEONARD'S BACK LANE       3       0<				
SOUTH ESPLANADE       39       30       13         SOUTHLANDS ROAD       99       116       23         SPECULATION STREET       20       29       30         SPEN LANE       3       2       1         SPENCER STREET       7       6       2         SPRINGFIELD AVENUE       4       0       4         SPURRIERGATE       31       20       21         ST ANDREW PLACE       1       6       1         ST ANDREWGATE       33       38       36         ST BENEDICT ROAD       167       58       79         ST CLEMENT'S GROVE       4       8       8         ST DENY'S ROAD       60       35       30         ST GEORGE'S PLACE       0       7       7         ST HELEN'S ROAD       1       0       0         ST JAMES MOUNT       0       3       0         ST JOHN STREET       84       79       80         ST JOHN STREET BACK LANE       0       0       3         ST JOHN'S CRESCENT       15       10       5         ST LEONARD'S BACK LANE       3       0       0         ST LEONARD'S PLACE       2       1				
SOUTHLANDS ROAD       99       116       23         SPECULATION STREET       20       29       30         SPEN LANE       3       2       1         SPENCER STREET       7       6       2         SPRINGFIELD AVENUE       4       0       4         SPURRIERGATE       31       20       21         ST ANDREW PLACE       1       6       1         ST ANDREWGATE       33       38       36         ST BENEDICT ROAD       167       58       79         ST CLEMENT'S GROVE       4       8       8         ST DENY'S ROAD       60       35       30         ST GEORGE'S PLACE       0       7       7         ST HELEN'S ROAD       1       0       0         ST JAMES MOUNT       0       3       0         ST JOHN STREET       84       79       80         ST JOHN STREET BACK LANE       0       0       3         ST JOHN'S CRESCENT       15       10       5         ST LEONARD'S BACK LANE       3       0       0         ST LEONARD'S PLACE       2       1       1				
SPECULATION STREET       20       29       30         SPEN LANE       3       2       1         SPENCER STREET       7       6       2         SPRINGFIELD AVENUE       4       0       4         SPURRIERGATE       31       20       21         ST ANDREW PLACE       1       6       1         ST ANDREWGATE       33       38       36         ST BENEDICT ROAD       167       58       79         ST CLEMENT'S GROVE       4       8       8         ST DENY'S ROAD       60       35       30         ST GEORGE'S PLACE       0       7       7         ST HELEN'S ROAD       1       0       0         ST JAMES MOUNT       0       3       0         ST JOHN STREET       84       79       80         ST JOHN STREET BACK LANE       0       0       3         ST JOHN'S CRESCENT       15       10       5         ST LEONARD'S BACK LANE       3       0       0         ST LEONARD'S PLACE       2       1       1				
SPEN LANE       3       2       1         SPENCER STREET       7       6       2         SPRINGFIELD AVENUE       4       0       4         SPURRIERGATE       31       20       21         ST ANDREW PLACE       1       6       1         ST ANDREWGATE       33       38       36         ST BENEDICT ROAD       167       58       79         ST CLEMENT'S GROVE       4       8       8         ST DENY'S ROAD       60       35       30         ST GEORGE'S PLACE       0       7       7         ST HELEN'S ROAD       1       0       0         ST JAMES MOUNT       0       3       0         ST JOHN STREET       84       79       80         ST JOHN STREET BACK LANE       0       0       3         ST JOHN'S CRESCENT       15       10       5         ST LEONARD'S BACK LANE       3       0       0         ST LEONARD'S PLACE       2       1       1				
SPENCER STREET       7       6       2         SPRINGFIELD AVENUE       4       0       4         SPURRIERGATE       31       20       21         ST ANDREW PLACE       1       6       1         ST ANDREWGATE       33       38       36         ST BENEDICT ROAD       167       58       79         ST CLEMENT'S GROVE       4       8       8         ST DENY'S ROAD       60       35       30         ST GEORGE'S PLACE       0       7       7         ST HELEN'S ROAD       1       0       0         ST JAMES MOUNT       0       3       12         ST JAMES MOUNT       0       3       0         ST JOHN STREET       84       79       80         ST JOHN STREET BACK LANE       0       0       3         ST JOHN'S CRESCENT       15       10       5         ST LEONARD'S BACK LANE       3       0       0         ST LEONARD'S PLACE       2       1       1		_		30
SPRINGFIELD AVENUE       4       0       4         SPURRIERGATE       31       20       21         ST ANDREW PLACE       1       6       1         ST ANDREWGATE       33       38       36         ST BENEDICT ROAD       167       58       79         ST CLEMENT'S GROVE       4       8       8         ST DENY'S ROAD       60       35       30         ST GEORGE'S PLACE       0       7       7         ST HELEN'S ROAD       1       0       0         ST JAMES MOUNT       0       3       0         ST JOHN STREET       84       79       80         ST JOHN STREET BACK LANE       0       0       3         ST JOHN'S CRESCENT       15       10       5         ST LEONARD'S BACK LANE       3       0       0         ST LEONARD'S PLACE       2       1       1				
SPURRIERGATE       31       20       21         ST ANDREW PLACE       1       6       1         ST ANDREWGATE       33       38       36         ST BENEDICT ROAD       167       58       79         ST CLEMENT'S GROVE       4       8       8         ST DENY'S ROAD       60       35       30         ST GEORGE'S PLACE       0       7       7         ST HELEN'S ROAD       1       0       0         ST HELEN'S SQUARE       14       33       12         ST JAMES MOUNT       0       3       0         ST JOHN STREET       84       79       80         ST JOHN STREET BACK LANE       0       0       3         ST JOHN'S CRESCENT       15       10       5         ST LEONARD'S BACK LANE       3       0       0         ST LEONARD'S PLACE       2       1       1		7	6	2
ST ANDREW PLACE       1       6       1         ST ANDREWGATE       33       38       36         ST BENEDICT ROAD       167       58       79         ST CLEMENT'S GROVE       4       8       8         ST DENY'S ROAD       60       35       30         ST GEORGE'S PLACE       0       7       7         ST HELEN'S ROAD       1       0       0         ST HELEN'S SQUARE       14       33       12         ST JAMES MOUNT       0       3       0         ST JOHN STREET       84       79       80         ST JOHN STREET BACK LANE       0       0       3         ST JOHN'S CRESCENT       15       10       5         ST LEONARD'S BACK LANE       3       0       0         ST LEONARD'S PLACE       2       1       1		•	0	4
ST ANDREWGATE       33       38       36         ST BENEDICT ROAD       167       58       79         ST CLEMENT'S GROVE       4       8       8         ST DENY'S ROAD       60       35       30         ST GEORGE'S PLACE       0       7       7         ST HELEN'S ROAD       1       0       0         ST HELEN'S SQUARE       14       33       12         ST JAMES MOUNT       0       3       0         ST JOHN STREET       84       79       80         ST JOHN STREET BACK LANE       0       0       3         ST JOHN'S CRESCENT       15       10       5         ST LEONARD'S BACK LANE       3       0       0         ST LEONARD'S PLACE       2       1       1	SPURRIERGATE	31	20	21
ST BENEDICT ROAD       167       58       79         ST CLEMENT'S GROVE       4       8       8         ST DENY'S ROAD       60       35       30         ST GEORGE'S PLACE       0       7       7         ST HELEN'S ROAD       1       0       0         ST JAMES MOUNT       0       3       12         ST JOHN STREET       84       79       80         ST JOHN STREET BACK LANE       0       0       3         ST JOHN'S CRESCENT       15       10       5         ST LEONARD'S BACK LANE       3       0       0         ST LEONARD'S PLACE       2       1       1		1	6	1
ST CLEMENT'S GROVE       4       8       8         ST DENY'S ROAD       60       35       30         ST GEORGE'S PLACE       0       7       7         ST HELEN'S ROAD       1       0       0         ST HELEN'S SQUARE       14       33       12         ST JAMES MOUNT       0       3       0         ST JOHN STREET       84       79       80         ST JOHN STREET BACK LANE       0       0       3         ST JOHN'S CRESCENT       15       10       5         ST LEONARD'S BACK LANE       3       0       0         ST LEONARD'S PLACE       2       1       1		33	38	36
ST DENY'S ROAD       60       35       30         ST GEORGE'S PLACE       0       7       7         ST HELEN'S ROAD       1       0       0         ST HELEN'S SQUARE       14       33       12         ST JAMES MOUNT       0       3       0         ST JOHN STREET       84       79       80         ST JOHN STREET BACK LANE       0       0       3         ST JOHN'S CRESCENT       15       10       5         ST LEONARD'S BACK LANE       3       0       0         ST LEONARD'S PLACE       2       1       1	ST BENEDICT ROAD	167	58	79
ST GEORGE'S PLACE       0       7       7         ST HELEN'S ROAD       1       0       0         ST HELEN'S SQUARE       14       33       12         ST JAMES MOUNT       0       3       0         ST JOHN STREET       84       79       80         ST JOHN STREET BACK LANE       0       0       3         ST JOHN'S CRESCENT       15       10       5         ST LEONARD'S BACK LANE       3       0       0         ST LEONARD'S PLACE       2       1       1	ST CLEMENT'S GROVE	4	8	8
ST HELEN'S ROAD       1       0       0         ST HELEN'S SQUARE       14       33       12         ST JAMES MOUNT       0       3       0         ST JOHN STREET       84       79       80         ST JOHN STREET BACK LANE       0       0       3         ST JOHN'S CRESCENT       15       10       5         ST LEONARD'S BACK LANE       3       0       0         ST LEONARD'S PLACE       2       1       1	ST DENY'S ROAD	60	35	30
ST HELEN'S SQUARE       14       33       12         ST JAMES MOUNT       0       3       0         ST JOHN STREET       84       79       80         ST JOHN STREET BACK LANE       0       0       3         ST JOHN'S CRESCENT       15       10       5         ST LEONARD'S BACK LANE       3       0       0         ST LEONARD'S PLACE       2       1       1	ST GEORGE'S PLACE	0	7	7
ST JAMES MOUNT       0       3       0         ST JOHN STREET       84       79       80         ST JOHN STREET BACK LANE       0       0       3         ST JOHN'S CRESCENT       15       10       5         ST LEONARD'S BACK LANE       3       0       0         ST LEONARD'S PLACE       2       1       1	ST HELEN'S ROAD	1	0	0
ST JOHN STREET       84       79       80         ST JOHN STREET BACK LANE       0       0       3         ST JOHN'S CRESCENT       15       10       5         ST LEONARD'S BACK LANE       3       0       0         ST LEONARD'S PLACE       2       1       1	ST HELEN'S SQUARE	14	33	12
ST JOHN STREET BACK LANE       0       0       3         ST JOHN'S CRESCENT       15       10       5         ST LEONARD'S BACK LANE       3       0       0         ST LEONARD'S PLACE       2       1       1	ST JAMES MOUNT	0	3	0
ST JOHN'S CRESCENT       15       10       5         ST LEONARD'S BACK LANE       3       0       0         ST LEONARD'S PLACE       2       1       1	ST JOHN STREET	84	79	80
ST LEONARD'S BACK LANE         3         0         0           ST LEONARD'S PLACE         2         1         1	ST JOHN STREET BACK LANE	0	0	3
ST LEONARD'S PLACE 2 1 1	ST JOHN'S CRESCENT	15	10	5
	ST LEONARD'S BACK LANE	3	0	0
ST MARGARET'S TERRACE 4 4 5	ST LEONARD'S PLACE	2	1	1
	ST MARGARET'S TERRACE	4	4	5

	2005 - 06	2006 - 07	2007 - 08
ST MARY'S	46	72	38
ST MARY'S LANE	2	6	5
ST OLAVE'S ROAD	41	73	60
ST PAUL'S SQUARE	2	11	6
ST PAUL'S TERRACE	11	9	4
	5	_	-
ST PETER'S GROVE	1	12	19
ST SAMPSON'S SQUARE	174	191	151
ST SAVIOURGATE	227	317	443
ST SAVIOUR'S PLACE	45	29	39
ST STEPHEN'S ROAD	1	1	0
ST THOMAS' PLACE	31	21	27
STAMFORD STREET WEST	9	1	1
STANLEY STREET	25	32	20
STATION RISE	0	1	0
STATION ROAD	2	1	0
STATION ROAD-HAXBY	2	0	0
STATION ROAD-POPPLETON	0	0	3
STOCKTON LANE	2	0	0
SURTEES STREET	9	2	2
SUTHERLAND STREET	0	5	4
SWANN STREET	37	23	25
SWINEGATE	78	108	81
SWINERTON AVENUE	0	0	5
SYCAMORE PLACE	12	10	6
SYCAMORE TERRACE	15	16	16
TADCASTER ROAD-DRINGHOUSES	25	5	3
TANNER ROW	28	19	22
TANNER ROW CAR PARK SERVICE RD	8	2	11
TANNER'S MOAT	118	108	55
TEA ROOM SQUARE	0	2	4
TECK STREET	4	1	7
TELFORD TERRACE	1	9	5
TERRY AVENUE	22	3	0
THE AVENUE	18	12	21
THE CRESCENT	68		
THE GREEN-ACOMB	12	41 6	34
			1
THE HORSESHOE	0	0	1
THE LEYES-OSBALDWICK	0	2	0
THE MOUNT	43	24	34
THE ROPEWALK	0	0	1
THE STONEBOW	56	74	92
THE VILLAGE-HAXBY	6	1	0
THIEF LANE	0	1	0
THOMAS STREET	0	0	1
THORPE STREET	56	60	51
TOFT GREEN	298	236	225
TOWER STREET	292	184	153
TOWNEND STREET	31	27	11
TRAFALGAR STREET	0	4	2
TRIBUNE WAY-CLIFTON WITHOUT	12	0	0
TRINITY LANE	6	12	9

	2005 - 06	2006 - 07	2007 - 08
TUDOR ROAD	1	10	12
TUKE AVE	0	1	2
UNION TERRACE	48	39	45
UNION TERRACE CLARENCE STREET LINK	6	1	1
UNIVERSITY ROAD-HESLINGTON	66	26	33
UPPER HANOVER STREET	3	0	1
UPPER NEWBOROUGH STREET	0	2	1
	22		-
UPPER PRICE STREET		9	14
UPPER ST PAUL'S TERRACE	3		0
VICTOR STREET	21	23	16
VICTORIA STREET	1	0	0
VINE STREET	66	25	67
VYNER STREET	51	65	95
WAIN'S ROAD	1	1	0
WALMGATE	338	330	345
WALNUT CLOSE-HESLINGTON	2	3	1
WALPOLE STREET	38	48	58
WALWORTH STREET SOUTH	1	2	0
WARD COURT	0	2	2
WARWICK STREET	11	11	30
WATER END	5	1	0
WATSON STREET	8	13	6
WATSON TERRACE	9	9	2
WAVERLEY STREET	17	24	38
WEDDALL CLOSE	1	0	1
WELLINGTON ROW	12	8	8
WELLINGTON STREET	18	28	21
WENLOCK TERRACE	37	15	19
WENTWORTH ROAD	16	27	37
WESLEY PLACE	3	6	3
WEST END-STRENSALL	0	0	1
WEST ESPLANADE	6	7	4
WESTERDALE COURT	0	0	1
WESTFIELD LANE-WIGGINTON	0	0	3
		_	_
WESTMINSTER ROAD	37	17	16
WESTWOOD TERRACE	0	2	15
WHENBY GROVE-HUNTINGTON	1 1	0	0
WHIP-MA-WHOP-MA-GATE	43	30	34
WHITBY AVENUE-HEWORTH WITHOUT	2	0	0
WHITE CROSS ROAD	33	27	26
WHITECROSS GARDENS	0	0	9
WIGGINTON ROAD	49	46	52
WIGGINTON TERRACE	16	8	10
WILKINSON WAY-STRENSALL	1	0	0
WILLIAM PLOWS AVENUE	5	0	1
WILLIS STREET	32	20	8
WILTON RISE	1	8	12
WINCHESTER AVE	0	3	0
WINDMILL LANE	6	0	7
WINDMILL RISE	1	0	0
WINTERSCALE COURT	0	0	1

	2005 - 06	2006 - 07	2007 - 08
WINTERSCALE STREET	7	17	7
WINTERSCALE STREET SERVICE ROAD	1	3	3
WOLSLEY STREET	7	12	8
WOODLEA BANK	1	0	0
YARBURGH GROVE	0	3	1
YEARSLEY CRES	0	5	1
YORK ROAD SERVICE ROAD-ACOMB	59	58	26
YORK ROAD-ACOMB	37	30	16
YORK ROAD-HAXBY	1	0	0
YORK-STAMFORD BRIDGE ROAD A166-DUNNINGTON/MURTON	42	24	13

## **APPENDIX D**

## Penalty Charge Notice (PCN) Cancellation Reasons 2007-08

	Total	% of Cancelled PCN's	% of all PCN's Issued
Total of all PCN's Issued 2007-08	21256		
Total Cancellations 2007-08	4168	100.00	19.61
Cancelled - Resident Parking Permit - a PCN was issued because no valid permit was displayed in the vehicle whilst it was parked in a resident's permit only parking bay. Valid permit subsequently produced by the motorist. PCN cancelled with a warning to display permit clearly.		19.84	3.89
Cancelled - Pay and Display Ticket - a PCN was issued because there was no ticket displayed in the vehicle. Valid ticket subsequently produced by the motorist. PCN cancelled with a warning to display ticket clearly.	786	18.86	3.70
<b>Cancelled - Disabled Badge Holder -</b> a PCN was issued because no valid disabled badge was displayed in the vehicle whilst it was parked in a place where only disabled badge holders may park. Valid disabled badge was subsequently produced by motorist. PCN cancelled with a warning to display badge clearly.		12.09	2.37
Cancelled - Training and Spoiled Penalty Charges including Drive Aways - a PCN was never actually issued because it was used for training purposes OR because the motorist drove off before a penalty charge could be issued.	497	11.92	2.34
<b>Cancelled - Foreign Vehicle or Driver</b> - Driver is foreign and has not paid the PCN. Cannot be legally pursued in their own country for a PCN that is issued in UK.	423	10.15	1.99
<b>Cancelled - Other Reasons -</b> e.g. Mitigating circumstances - the motorist agrees that the PCN was correctly issued but provides sufficient compelling reasons for cancellation to be considered.		7.17	1.41
<b>Cancelled - DVLA -</b> Unable to establish ownership of vehicle due to DVLA records being out of date or motorist providing evidence that they were not the owner of the vehicle at the time that the PCN was issued.		7.01	1.37
Cancelled - Attendant Issuing Mistakes - for example wrong vehicle registration or location entered on PCN.		3.72	0.73
Cancelled - Loading/Unloading - the motorist has provided evidence that, at the time the PCN was issued, an exemption for loading or unloading applied and the motorist was loading or unloading.	90	2.16	0.42
<b>Cancelled - Car Park Permit Holders -</b> a PCN was issued because no valid permit was displayed in the vehicle whilst it was parked in a council car park. Valid permit subsequently produced by motorist. PCN Cancelled with a warning to display permit clearly.		2.11	0.41
Cancelled - Clerical & IT Errors - administrative omissions, legal discrepancies and IT problems	68	1.63	0.32
Cancelled - Signs and Lines - The signs and/or lines where the PCN was issued were not sufficient for a reasonable motorist to know that they were not allowed to park there, for example the lines may not be sufficiently clear or the sign obscured or incorrect.		1.22	0.24

Cancelled - Vehicle Broken Down - the motorist has provided evidence that, at the time the PCN was issued, the vehicle had a mechanical problem that prevented it from being moved and the vehicle was subsequently moved within a reasonable amount of time.		0.89	0.17
Cancelled - Illness of Driver or Passengers - the motorist has provided medical evidence that the driver or passenger was unable to return to their vehicle within the time period stipulated.	26	0.62	0.12
Cancelled - Vehicle Stolen & Other Crime - the motorist has provided evidence (e.g. Police incident number) that at the time the PCN was issued the vehicle had been stolen or the driver/passengers had been subject to some other crime.	10	0.24	0.05
Cancelled - Pay & Display Machine Faults - there is sufficient reasonable doubt to conclude that at the time the PCN was issued the pay and display machine may not have been working correctly.	9	0.22	0.04
Cancelled - Appeal Allowed by Parking Adjudicator - the council turned down the representations of the motorist that the PCN was wrongly issued and the motorist subsequently appealed to the national independent adjudicator and was successful in their appeal.		0.14	0.03

## **APPENDIX E**

## Parking Contravention Codes, Observation Times and Grace Periods

Code	Contravention Description	Where Applicable	Observation Time and Grace Periods
	ON-STREET		
01	Parked in a restricted street during prescribed hours	Yellow Lines	5 mins from first observation
02	Parked or loading/unloading in a restricted street where waiting and loading/unloading restrictions are in force	Loading Bans	NIL
05	Parked after the expiry of paid for time	On -Street Pay & Display Bays	10 mins in excess of expiry time of ticket
06	Parked without clearly displaying a valid pay and display ticket or voucher	On -Street Pay & Display Bays	10 mins from first observation
07	Parked with payment made to extend the stay beyond initial time	On -Street Pay & Display Bays	10 mins in excess of maximum permitted time
12	Parked in a residents or shared use parking place without clearly displaying either a permit or pay and display ticket issued for that place	Respark and Shared Use Bays where no permit or ticket is displayed.	5 mins in excess of maximum permitted time.
16	Parked in a permit space without displaying a valid permit	Respark (Specific permit holder marked bays)	NIL
19	Parked in a residents' or shared use parking place or zone displaying an invalid permit or an invalid pay and display ticket	Resident Parking and Shared Use Bays where an INVALID permit or ticket is displayed.	5 mins in excess of maximum permitted time
21	Parked in a suspended bay or space or part of bay or space	Suspended Bays	NIL
22	Re-parked in the same parking place or zone within one hour* of leaving	ALL On-Street Parking Bays	NIL after 2 observations within 60 mins
23	Parked in a parking place or area not designated for that class of vehicle	ALL On-Street Parking Bays	NIL
24	Not parked correctly within the markings of the bay or space	ALL On-Street Parking Bays	NIL

Code	Contravention Description	Where Applicable	Observation Time and Grace Periods
25	Parked in a loading place during restricted hours without loading	Loading Bays	5 mins from first observation
30	Parked for longer than permitted	L/W Bays On Street P&D	5 mins in excess of maximum permitted time
40	Parked in a designated disabled person's parking place without displaying a valid disabled person's badge in the prescribed manner	On-Street Disabled Bays	NIL
42	Parked in a parking place designated for police vehicles	Police Bays	NIL
45	Parked on a taxi rank	Taxi Ranks	NIL
46	Stopped where prohibited (on a red route or clearway)	Clearways	NIL
47	Stopped on a restricted bus stop or stand	Bus Stop Clearways	NIL
48	Stopped in a restricted area outside a school when prohibited	School No Stopping Areas	NIL
49	Parked wholly or partly on a cycle track or lane	Cycle Track	NIL
61	A heavy commercial vehicle wholly or partly parked on a footway, verge or land between two carriageways	Footway, verge or land between two carriageways.	NIL
99	Stopped on a pedestrian crossing or crossing area marked by zigzags	Pedestrian Crossings	NIL

Code	Contravention Description	Where Applicable	<b>Observation Time and Grace Periods</b>
	OFF-STREET (CAR PARKS)		
73	Parked without payment of the parking charge	Car Parks where mobile phone payment IS available	10 mins
74	Using a vehicle in a parking place in connection with the sale or offering or exposing for sale of goods when prohibited	Car Parks	NIL
80	Parked for longer than the maximum period permitted	Car Parks	10 mins in excess of maximum permitted time
81	Parked in restricted area in a car park	Car Parks	NIL
82	Parked after the expiry of paid for time	Car Parks	10 mins in excess of expiry time
83	Parked in a car park without clearly displaying a valid pay and display ticket or voucher or parking clock	Car Parks where mobile phone payment is NOT available	10 mins
84	Parked with additional payment made to extend the stay beyond time first purchased	Car Parks	10 mins in excess of maximum permitted time
85	Parked in a permit bay without clearly displaying a valid permit	Car Parks	NIL
86	Parked beyond the bay markings	Car Parks	NIL
87	Parked in a designated disabled person's parking place without displaying a valid disabled person's badge in the prescribed manner	Car Parks	NIL
89	Vehicle parked exceeds maximum weight or height or length permitted in the area	Car Parks	NIL
90	Re-parked within one hour* of leaving a bay or space in a car park	Car Parks	NIL after 2 observations within 60 mins
91	Parked in a car park or area not designated for that class of vehicle	Car Parks	NIL
92	Parked causing an obstruction	Car Parks	NIL
93	Parked in a car park when closed	Car Parks	NIL
95	Parked in a parking place for a purpose other than the designated purpose for the parking place	Car Parks	NIL
96	Parked with engine running where prohibited	Union Terrace Coach Park	5 mins